

# Agenda Subdivision & Development Appeal Board Hearing May 31, 2022 at 1:00 p.m. Electronic Hearing Via Zoom

- 1. Call to Order
- 2. Adoption of Agenda
- 3. Adoption of Minutes
  - (1) April 21, 2022 Meeting Minutes
  - (2) May 6, 2022 Meeting Minutes
- 4. Postponed Appeal Hearing

#### PL20210423

1330, 1338, 1342 1st Avenue Plan 1095f, Block 94 that Portion of Lot 15 which lies to the SE of the NW 25 feet thereof and all of Lot 16 Plan 1095f, Block 94 Lot 14 and the NW 25 feet throughout of Lot 15 Plan 1095f, Block 94, Lot 13

13 Townhouse Units and 6 Common Amenity Housing Units Development Maximum Density, Maximum Eave Line Height, Maximum Canopy Projection in Rear Yard, and Building Stepback Variance.

Appeal against an approval by the Canmore Planning Commission.

- 5. Other Business None
- 6. Adjournment



**UNAPPROVED** 

## TOWN OF CANMORE MINUTES

Subdivision and Development Appeal Board Hearing Electronic via Zoom April 21, 2022, at 2:00 p.m.

#### **MEMBERS PRESENT**

Public Representatives: Michelle Cooze, Jim Bell, Harry Scott Councillor Representative: Joanna McCallum Recording Secretary/Clerk: Katy Bravo Stewart

#### **MEMBERS ABSENT**

Public Representatives: Graham Lock, Darlene Jehn, Peter Moreland-Giraldeau Councillor Representative: Karen Marra

#### **ADMINISTRATION STAFF PRESENT**

Riley Welden, Whitney Smithers, Marcus Henry, Clair Ellick, and Jolene Noël.

#### 1. CALL TO ORDER

Vice Chair, Michelle Cooze, called the meeting to order at 2:00 p.m.

MOTION CARRIED UNANIMOUSLY

#### 2. ADOPTION OF HEARING MEETING AGENDA

It was moved by the Vice Chair that the agenda of April 21, 2022 SDAB Meeting, be adopted as presented.

MOTION CARRIED

UNANIMOUSLY

#### 3. ADOPTION OF MINUTES

The Vice Chair inquired if there were any proposed changes or amendments to the March 3, 2022 SDAB Meeting Minutes.

Member, J. McCallum, noted that her name was misspelled. It was stated that there were several other administrative changes proposed by the Vice Chair, it was determined that these Minutes would be updated and re-circulated to all members for opportunity to review the proposed changes. The March 3, 2022 SDAB meeting minutes will be adopted at a future SDAB Agenda.

MOTION CARRIED UNANIMOUSLY

The Vice Chair inquired if there were any changes or amendments to the March 9, 2022 SDAB meeting minutes. There were no changes proposed by members. The Vice Chair moved that the March 9, 2022 SDAB Meeting minutes be adopted, as presented.

MOTION CARRIED UNANIMOUSLY

Minutes approved by:	

Subdivision & Development Appeal Board April 21, 2022 Page **2** of **4** 

#### 4. APPEAL

PL20210423

1330, 1338, 1342 1st Avenue Plan 1095f, Block 94

that Portion of Lot 15 which lies to the SE of the NW 25 feet

thereof and all of Lot 16 Plan 1095f, Block 94

Lot 14 and the NW 25 feet throughout of Lot 15

Plan 1095f, Block 94, Lot 13

13 Townhouse Units and 6 Common Amenity Housing Units Development

Maximum Density, Maximum Eave Line Height, Maximum Canopy Projection in Rear Yard, and Building Stepback Variance.

Appeal against an approval by the Canmore Planning Commission

#### PRELIMINARY ISSUE

The Clerk informed the SDAB Members that 42-pages of late submissions were received from the Appellant, Applicant, and by members of the public. The Clerk stated that it is the decision of the SDAB if they will receive the materials as new information at this time.

#### **IN-CAMERA**

The Vice Chair recommended to go in-camera at 2:07 p.m. to discuss the preliminary issue regarding the late submissions.

MOTION CARRIED UNANIMOUSLY

Out of Camera at 2:12 p.m.

Technical difficulties at 2:13 p.m.
All parties rejoined the Zoom Meeting and commenced at 2:21 p.m.

#### APPELLANTS INTRODUCTION AND OPPORTUNITY FOR ANY OBJECTIONS

The Appellant, S. Hennessey, identified himself to the Board.

The Vice Chair asked the Appellant if they had any objections to the Board Members present at the hearing. There were no objections to the Board Members present.

The Vice Chair asked if the Appellant received a copy of the 42-pages of new information that was circulated by the Clerk. The Appellant stated that they have received a copy and have reviewed the materials. They had no objection.

#### APPLICANTS INTRODUCTION AND OPPORTUNITY FOR ANY OBJECTIONS

The Applicant, D. Hildebrand, and Spokesperson, K. Elhatton-Lake, identified themselves to the Board.

The Vice Chair asked the Applicant and Spokesperson if they had any objections to the Board Members present at the hearing. There were no objections to the Board Members present.

The Vice Chair asked if the Applicant received a copy 42-pages of new information that was circulated by the Clerk. The Appellant stated that they received a copy and reviewed the materials. They had objection.

#### ADMINISTRATION INTRODUCTION AND OPPORTUNITY FOR ANY OBJECTIONS

The Planning Staff Administration presented themselves to the Board.

Minutes approved by:	
----------------------	--

Subdivision & Development Appeal Board April 21, 2022 Page **3** of **4** 

The Vice Chair asked the Administration if they had any objections to the Board Members present at the hearing. There were no objections to the Board Members present.

The Vice Chair asked Administration if they have received a copy of the 42-pages of new information that was circulated by the Clerk. The file manager, R. Welden, stated that they had received a copy, but had not had an opportunity to review the materials thoroughly. R. Welden stated that Administration did not have any objection to the new information that was circulated. However, Administration did not have an opportunity to review it thoroughly and therefore would not be in a position to provide comments or recommendation regarding the new information to the Board at that time.

#### **BOARD OPPORTUNITY FOR ANY OBJECTIONS**

The Vice Chair asked the SDAB members if they have received a copy of the 42-pages of new information that was circulated by the Clerk, and if there were any concerns regarding accepting it as new information and proceeding with the hearing.

- Member, H. Scott, had received the new information but did not have an opportunity to review the materials.
- J. McCallum had received the new information but did not have an opportunity to review the materials.
- J. Bell had received the new information and did have an opportunity to review the materials briefly.
- Vice Chair, M. Cooze, had received the new information but did not have an opportunity to review the materials.

#### **PRELIMINARY ISSUE DISCUSSION**

The Applicants Spokesperson, K. Elhatton-Lake, stated that the Appellant and Applicant wished to proceed forward with the hearing to resolve the matter, and recommended half an hour recess for all parties to have an opportunity to review the new information.

The Applicant, D. Hildebrand, noted that he did not feel that the new information materially changed the proposed development.

Board Member, J. Bell, requested clarification on SDABs jurisdiction based on the new materials. This was addressed by Administration and the Applicants Spokesperson, K. Elhatton-Lake, stated that in terms of authority and jurisdiction of the SDAB within the Municipal Government Act (MGA) outlines in Section 687 (3)(c) the following:

"687(3) At a hearing under section 686, the board hearing the appeal must hear...
(c) may confirm, revoke or vary the order, decision or development permit or any condition attached to any of them or make or substitute an order, decision or permit of its own;"

#### **IN-CAMERA**

The Vice Chair proposed that the Board go in-camera to discuss the preliminary issue at 2:35 p.m.

MOTION CARRIED UNANIMOUSLY

Out of Camera at 3:50 p.m.

#### **DISCUSSION**

The Vice Chair stated the SDAB decided to accept the 42-pages of late materials as new information. The Vice Chair further stated that, after having an opportunity to briefly review new information, the SDAB decided, in the interest of maintaining procedural fairness, to adjourn and postpone hearing the Appeal on its

Minutes approved	l by:	
------------------	-------	--

Subdivision & Development Appeal Board April 21, 2022 Page 4 of 4

merits. The SDAB considered the nature and extent of the new information sufficient to warrant (i) an opportunity for review and response by the other Appellants, (ii) advertising and opportunity for review by other interested persons, (iii) review and response by Planning Staff Administration, and (iv) fulsome review by the SDAB members. The Vice Chair stated that the adjourned hearing would be re-advertised in the Rocky Mountain Outlook after the SDAB Clerk coordinated department availability with that of the Appellants, the Applicant and the SDAB members.

The Vice Chair requested that the Appellants and Applicant be prepared to address the issue of whether or not the proposed Development meets the Land Use Bylaw 2018-22 (LUB) requirements, specifically with respect to the definition of "common amenity housing", at the adjourned hearing.

oordinated and identified by the Clerk.	
	MOTION CARRIED UNANIMOUSLY
	Michelle Cooze, Vice Chair
	Katy Bravo Stewart, SDAB Clerk
	Minutes approved by:



**UNAPPROVED** 

## TOWN OF CANMORE MINUTES

Subdivision and Development Appeal Board Hearing Electronic via Zoom May 6, 2022, at 2:00 p.m.

#### **MEMBERS PRESENT**

Public Representatives: Graham Lock, Harry Scott, and Jim Bell Councillor Representative: Karen Marra

Recording Secretary/Clerk: Katy Bravo Stewart

#### **MEMBERS ABSENT**

Public Representatives: Michelle Cooze, Darlene Jehn, Peter Moreland-Giraldeau Councillor Representative: Joanna McCallum

#### ADMINISTRATION STAFF PRESENT

Lauren Miller, Marcus Henry, Eric Bjorge, and Jolene Noël.

#### 1. CALL TO ORDER

Chair, G. Lock, called the meeting to order at 2:00 p.m.

MOTION CARRIED UNANIMOUSLY

#### 2. ADOPTION OF HEARING MEETING AGENDA

It was moved by the Chair that the agenda of May 6, 2022 SDAB Meeting, be adopted as presented.

MOTION CARRIED UNANIMOUSLY

#### 3. ADOPTION OF MINUTES

None

#### 4. APPEAL

PL20210505

Lot 29, Plan 781 00778

302 Larch Place

For an Alteration and Addition (with Height Variance) to an Existing Detached Dwelling Appeal against an approval by a Development Officer.

#### APPELLANTS INTRODUCTION AND OPPORTUNITY FOR ANY OBJECTIONS

The Appellants, P. and N. Stoliker, identified themselves to the Board.

The Chair asked the Appellants if they had any objections to the Board Members present at the hearing. There were no objections to the Board Members present.

#### **HEARING OUTLINE**

The Chair outlined the hearing process for all present. There were no objections from the Appellants or Applicants, or anyone in the audience.

Minutes approved by:	
----------------------	--

#### ADMINISTRATION'S PRESENTATION OF THE APPLICATION AND DECISION

The Planning Technician, E. Bjorge, gave a verbal and visual presentation detailing the application. The Planning Technician responded to questions from the Board.

#### APPELLANTS PRESENTATION OF THE APPLICATION AND DECISION

The Appellants, P. and N. Stoliker, provided a verbal presentation to the Board. The Appellants answered questions from the Board.

#### THOSE SPEAKING IN FAVOUR OF THE APPEAL

None

#### CORRESPONDENCE RECEIVED IN FAVOUR OF THE APPEAL

None

#### APPLICANTS PRESENTATION OF THE APPLICATION AND DECISION

The Applicant Spokespersons, R. Spinner with HSS Design Company, provided a verbal presentation to the Board referring to his written submission at the hearing. The Applicant Spokespersons answered questions from the Board.

#### THOSE SPEAKING IN OPPOSITION TO THE APPEAL

None.

#### CORRESPONDENCE RECEIVED IN OPPOSITION TO THE APPEAL

None.

#### THOSE SPEAKING NEITHER IN FAVOUR NOR IN OPPOSITION OF THE APPEAL

None.

### CORRESPONDENCE RECEIVED NEITHER IN FAVOUR NOR IN OPPOSITION REGARDING THE APPEAL

None.

#### COMMENTS/CLARIFICATION BY THE APPELLANT

The Appellants, P. and N. Stoliker, provided their closing remarks to the board.

#### **COMMENTS/CLARIFICATION BY THE APPLICANT SPOKESPERSON**

The Applicant Spokesperson, R. Spinner, provided his closing remarks to the Board.

#### COMMENTS/CLARIFICATION BY ADMINISTRATION

The Planning Technician, E. Bjorge, provided administration's closing remarks to the Board and answered any questions the Board had.

#### 5. OTHER BUSINESS

None.

#### 6. ADJOURNMENT

The Chair announced this portion of the hearing closed and that, in accordance with the provincial legislation, the Board is required to hand down its decision within 15 days from today's date. No decision is binding until the Board issues a written decision.

Minutes approved by	۷:		

Subdivision & Development Appeal Board May 6, 2022 Page **3** of **3** 

The Chair moved that the public hearing of May 6, 2022, be adjourned at 3:42 p.m	The	Chair	moved	that the	public	hearing	of May	76,	2022.	be ad	iourned 2	ıt 3:42 1	p.m
--	-----	-------	-------	----------	--------	---------	--------	-----	-------	-------	-----------	-----------	-----

ljourned at 3:42 p.n	a.
	MOTION CARRIED UNANIMOUSLY
_	Graham Lock, Chair
Katy	Bravo Stewart, SDAB Clerk

#### 4. Appeal Hearing

#### Appeal against an approval by the Canmore Planning Commission.

#### PL20210423

1330, 1338, 1342 1st Avenue Plan 1095f, Block 94 that Portion of Lot 15 which lies to the SE of the NW 25 feet thereof and all of Lot 16 Plan 1095f, Block 94 Lot 14 and the NW 25 feet throughout of Lot 15 Plan 1095f, Block 94, Lot 13

13 Townhouse Units and 6 Common Amenity Housing Units Development Maximum Density, Maximum Eave Line Height, Maximum Canopy Projection in Rear Yard, and Building Stepback Variance.

#### Submitted by the Appellant Sean Hennessey on behalf of:

Sean Hennessey; 2, 1401 1st Ave
Roberta MacDonald; 2, 1401 1st Ave
Beth Turcotte; 1-1411 1st Ave
Derek Turcotte; 1-1411 1st Ave
Tara van Kessel; 1, 1401 1st Ave
Craig Gaunce; 1, 1401 1st Ave
Cindy Chu; 1239A 1st Ave
Robert Khuu; 1239A 1st Ave
Joanne Young; 2, 1411 1st Ave
Joey Young; 2, 1411 1st Ave
Julia Rayne; 135 15th St
Aleks Schantz; 3, 1401 1st Ave
Simon Schantz; 3, 1401 1st Ave



#### NOTICE OF APPEAL Application Form

To help expedite processing your application, the submission of this form using the fillable fields is greatly appreciated.

PROPERTY INFORMAT	TION				
Municipal Address	11014	Development Pe	ermit/Subdivision Application File Number		
1330 - 1342 1 Ave	a .	PL202104	.7.7		
APPELLANT INFORM		T LZOZ TO	12.0		
Name of Appellant	ATION	Agent Name (If	annlicable)		
Sean Hennessey			Traille (II applicable)		
	,				
Mailing Address (for notification	on purposes)				
FOIP					
375.75	ovince	Postal Code			
FOIP FO	DIP	FOIP			
Phone Number (Day)		Email			
FOIP		FOIP			
🗾 The appellant/agent, gi	ves authorization for e	electronic comm	unication by the Clerk, using the email provided on this Notice of Appeal		
			ust submit separate Notice of Appeal forms)		
Development Permit		Application	Stop Order		
<ul> <li>Approval</li> <li>Conditions of Approval</li> </ul>	Approv	al ons of Approval	Stop Order		
Refusal	☐ Conditi	ons or reprioral			
		evopment Author			
		eopment Author			
OIP Notification: This personal Privacy Act (FOIP) and is managunicipal Records Officer at munic	l information is being collect	ed under the author rovisions of FOIP. If see note, the Municip	ity of the Municipal Government Act (MGA) and the Freedom of Information and Protection you have any questions about the collection of your personal information, contact the al Clerk's Office should <u>only</u> be contacted regarding FOIP Inquires.		
OIP Notification: This personal Privacy Act (FOIP) and is managunicipal Records Officer at municipal generations.	I information is being collected in accordance with the pripot clerk①canmore.ca. Plea	ed under the author rovisions of FOIP. If use note, the Municip Date (N	ity of the Municipal Government Act (MGA) and the Freedom of Information and Protection you have any questions about the collection of your personal information, contact the		
Please see the attached property of the attach	I information is being collected in accordance with the pripot clerk①canmore.ca. Plea	ed under the author rovisions of FOIP. If use note, the Municip Date (N	ity of the Municipal Government Act (MGA) and the Freedom of Information and Protection you have any questions about the collection of your personal information, contact the al Clerk's Office should <u>only</u> be contacted regarding FOIP inquires.		
OIP Notification: This personal Privacy Act (FOIP) and is managunicipal Records Officer at municipal generations.	I information is being collected in accordance with the pripot clerk①canmore.ca. Plea	ed under the author rovisions of FOIP. If use note, the Municip Hennessey 5-06'00' 03/2	ity of the Municipal Government Act (MGA) and the Freedom of Information and Protection you have any questions about the collection of your personal information, contact the al Clerk's Office should <u>only</u> be contacted regarding FOIP Inquires.		
Privacy Act (FOIP) and is manag- unicipal Records Officer at munic Signature of appellant/agent Sean Hennesse	I information is being collected in accordance with the pripot clerk①canmore.ca. Plea	ed under the author rovisions of FOIP. If use note, the Municip Hennessey 5-06'00' 03/2	ity of the Municipal Government Act (MGA) and the Freedom of Information and Protection you have any questions about the collection of your personal information, contact the al Clerk's Office should only be contacted regarding FOIP inquires.  MM/DD/YYYY)  20/2022  FICE USE ONLY		

#### Appeal of the Approval of Development Permit Application PL20210423

The approved development consists of 13 townhouse units and six staff housing units (19 units in total) in four buildings located within the Teepee Town Area Redevelopment Plan. Each of the 13 townhouses will have three bedrooms, while each of the six staff housing units will have five bedrooms. Therefore, the approved development will have a total of 69 bedrooms (39 in townhouses, 30 in staff housing). The approved development replaces three single family homes. The approved development requires four variances to the regulations: maximum density, eaveline height, building step back above the eaveline, and canopy projection.

This appeal is based on the following six issues associated with the approved development.

1) **Zoning** – The approved development is on 1<sup>st</sup> Ave in the Teepee Town community. This area primarily consists of single-family homes, duplexes, triplexes, and four-plexes. The area is zoned for low-medium density housing. Currently, three single family homes occupy the lots that are to be developed and fit with other housing in the area and with the allowed zoning. The approved development does neither.

Currently, the three single family homes each with three bedrooms, house fewer than ten people. The approved development replaces those houses with four building with a total of 69 bedrooms. Assuming a person per bedroom, the implication is that there will be a minimum of 69 people living in the approved development. But, 30 of bedrooms will be for staff housing. It is well known that staff housing in the Bow Valley often exceeds normal occupancy limits. It is highly probable that many of the staff housing units will house two people.

If so, this implies that there could be as many as 99 people living in the approved development. Even with an average of 1.5 people per bedroom in the staff housing, the approved development would house 84 people. Regardless, the conclusion is that the approved development would not meet the area's allowed low-medium density zoning requirement. The Subdivision & Development Appeal Board should overturn this development approval based solely on it not meeting the zoning requirements of the area.

2) <u>Parking</u> – The approved development provides 14 parking stalls for the 13 townhouses. This is very tight given that upwards of 39 people will be living in the 13 units. Based on observation, the average number of vehicles per housing unit in the Teepee Town area is at least 1.5. This implies that the approved development should have allowed for about 20 parking stalls. But the real parking issue is for the staff housing units. The development plan

1

provides for 12 parking stalls for six units each with five bedrooms. That is 12 parking stalls for 30 bedrooms and upwards of 60 people. To the say the least, this is inadequate.

The development plan does provide for many bike parking stalls and yes, in Canmore, biking is a very popular mode of transport. But the vast majority of households in Canmore own vehicles. This is the case since Canmore is a Canadian mountain town with long winters. The town is 110 kms away from a major city and close to a four National Parks and a vast Provincial Park. As well the public transit system is very limited in terms of locations visited, and frequency of service. In this community, people have vehicles and they drive. It is not realistic to suggest that people will regularly bike to Calgary, or to Lake Louise, or to hiking trails off the Smith Dorrien Trail.

As an example, in the triplex in which I live, there are 13 people (9 adults, 4 children). Combined, there are seven vehicles. Consider your own situation. How many vehicles are in your and your neighbours housing units. Now consider, how many vehicles there will be in the approved development with 19 units and upwards of 90 people? The whole area around 1st and 2nd Aves and 13th Street will see vastly increased traffic and the streets will become parking lots.

Yes, it would be great if people didn't drive vehicles but rather took public transit, or biked, or walked everywhere they wanted to go. But that is not reality and this is not Utopia. People have vehicles for convenience and ease of living. Not providing parking spaces in a housing development is not going to mean people won't have vehicles. It just means that the whole neighborhood will become congested with vehicles and reduce the quality of life for everyone living there, particularly for the people living in the approved development.

- 3) <u>Traffic</u> As indicated above, more vehicles lead to in more traffic. There are many young children now living in the area around the approved development. There are no sidewalks and no street lights. With increased traffic comes the higher probability of accidents involving people walking on streets crowded with parked cars. The approved development will not have a significant positive impact on the community, it will have a significant negative impact on the neighbourhood.
- 4) <u>Variances</u> The previous items discussed the allowed maximum density variance. This variance violates the allowed zoning of the area. The approved development is high density not the allowed low-medium density. Simply, there are too many units housing too many people in the approved development. The Building Eaveline Height variance as well as the Building Step-Back variance will impact the view and the amount of light received by neighbours on either side of the approved development. In summary, these three variances should not be granted.

- 5) <u>Garbage Disposal</u> There is nothing in the approved development concerning garbage disposal. Currently, the two garbage disposal units located on the corner of 13<sup>th</sup> Street and 1<sup>st</sup> Ave service dozens of households in the neighbourhood. The two garbage disposal units fill every day. During busy times, they are often overfilled. In addition, garbage regularly litters the area surrounding the disposal units. What happens when the approved development with an additional 19 housing units starts disposing of their garbage?
- 6) <u>Noise</u> Currently, the neighbourhood mostly consists of families. The approved development will attract upwards of 60 younger transient workers. This will result in increased traffic and noise greatly changing the ambience of the area. Again, the approved development will have a significant negative impact on the community.

In summary, the approved development does not fit with the current nature of this part of Teepee Town. The development is simply too large, housing too many people for the allotted space and for this neighbourhood. The undersigned respectively request that the Subdivision & Development Appeal Board overturn the approval provided to Development Permit Application PL20210423.

#### Sincerely,

Sean Hennessey; 2, 1401 1st Ave Roberta MacDonald; 2, 1401 1st Ave Beth Turcotte; 1-1411 1st Ave Derek Turcotte; 1-1411 1st Ave Tara van Kessel; 1, 1401 1st Ave Craig Gaunce; 1, 1401 1st Ave Cindy Chu; 1239A 1st Ave Robert Khuu; 1239A 1st Ave Joanne Young; 2, 1411 1st Ave Joey Young; 2, 1411 1st Ave Julia Rayne; 135 15th St Aleks Schantz; 3, 1401 1st Ave Simon Schantz; 3, 1401 1st Ave

## **SUBDIVISION AND** EVELOPMENT APPEAL BOARD

#### STAFF REPORT



DATE OF HEARING: APRIL 21, 2022

13 TOWNHOUSE UNITS AND 6 COMMON AMENITY PROPOSED DEVELOPMENT:

**HOUSING UNITS** 

APPLICATION NUMBER: PL20210423

THAT PORTION OF LOT 15 WHICH LIES TO THE LEGAL DESCRIPTION:

SOUTHEAST OF THE NORTH WEST 25 FEET THEREOF AND

ALL OF LOT 16; BLOCK 94; PLAN 1095F

LOT 14 AND THE NORTH WESTERLY 25 FEET THROUGHOUT OF LOT 15; BLOCK 94; PLAN 1095F

LOT 13; BLOCK 94; PLAN 1095F

1330, 1338, 1342 IST AVENUE CIVIC ADDRESS:

**CURRENT USE(S): DETACHED DWELLINGS** 

APPLICANT: ARBUS MOUNTAIN HOMES

#### **EXECUTIVE SUMMARY**

This application proposes four residential buildings with a total of 19 units located at 1330-1342 Ist Avenue. The subject property is located within the Teepee Town Area Redevelopment Plan (ARP) area and is designated Teepee Town Comprehensive Redevelopment District – Subdistrict 'A' (TPT-CR - 'Sub A'). The proposed development consists of 13 Townhouse units and 6 Common Amenity Housing Units in the following configuration:

- one (I) four-unit townhouse building and one (I) five-unit townhouse building fronting onto Ist Avenue;
- two buildings that each consist of two townhouse units and a three-unit common amenity housing fronting onto the rear lane.

The proposed development requires four variances to the regulations of Land Use Bylaw 2018-22 (LUB), including maximum density, eaveline height, building step back above the eaveline, and canopy projection.

Administration recommends approval of PL20210423, as the proposed development aligns with the Municipal Development Plan and Teepee Town ARP policy direction and requirements of the Land Use Bylaw.

#### **BACKGROUND**

#### **Municipal Development Plan (MDP)**

The Town of Canmore MDP provides relevant policy direction regarding Neighbourhood Residential and Affordable Housing Goals and Policies (Section 2.3.1, Section 5.1.1 Section 5.3.4, Section 6.1.5 – see Attachment 6).

The proposed development aligns with the MDP goals and policy direction as it:

- Provides a form of affordable market housing in an existing neighbourhood by including common amenity housing;
- Consists of a multi-unit residential development that provides greater density and more variety and mix of housing types;
- Contributes to greater inclusivity and the gradual redevelopment and change of an existing neighbourhood.

#### Teepee Town Area Redevelopment Plan (ARP)

The subject site is located within the 'Low-Medium Density' Land Use Area of the Teepee Town Area Redevelopment Plan (see Attachment 2). The purpose of this area is:

To provide for residential development at low to medium densities that may include accessory dwelling units and common amenity housing. It generally allows for the replacement of existing detached houses with duplexes and 4-unit townhouses.

The Teepee Town Area Redevelopment Plan provides relevant policy direction regarding building use, form, orientation and architectural style (Section 4.1.2 – see Attachment 6)

The proposed development generally aligns with the purpose and policy direction of the ARP as it:

- consists of a medium density residential development;
- includes townhouses and common amenity housing;
- preserves mature trees;
- proposes a contemporary architectural style; and
- buildings and entrances face the street.

The Canmore Planning Commission approved PL20210423 with the proposed variances as it aligns with the Town's goals and policies related to providing additional housing in a form that contributes to increased market affordable housing and potential employee housing in Canmore.

#### **EXISTING SITE**

The subject site is located within Teepee Town Comprehensive Redevelopment District – Subdistrict 'A'. This district was created to implement policy direction of the Teepee Town ARP. The site currently consists of three separate titled parcels, each with an existing detached dwelling. The site fronts onto I<sup>st</sup> Avenue to the west and has a rear lane to the east.

Adjacent uses include:

- detached dwellings directly to the north and south and also across the lane to the east;
- a three-plex dwelling, detached dwellings and a vacant site across Ist Avenue to the west.

Please refer to Attachment I for site context images.

#### **BYLAW CONFORMANCE/VARIANCE DISCUSSION**

The subject site is located in the TPT-CR - 'Sub A'. The purpose of this district (generally) is to allow for the residential and mixed-use redevelopment of the Teepee Town area, in accordance with the Teepee Town Area Redevelopment Plan. The purpose of subdistrict 'A' is to provide for residential development at low-medium densities that may include accessory dwelling units and other compatible residential neighbourhood uses.

The proposed development consists of four residential buildings containing a total of 19 units configured as follows:

- one (I) four-unit townhouse building and one (I) five-unit townhouse building fronting onto Ist Avenue;
   and
- two (2) two-unit townhouse and three-unit common amenity housing buildings fronting onto the rear lane.

Townhouse is a Permitted use, while Common Amenity Housing is a Discretionary use in this district. The Common Amenity Housing units are intended to be sold to employers in Canmore who seek to provide long-term housing for their employees. The six Common Amenity Housing units consists of a common kitchen/living room area and five individual bedrooms with private bathrooms. The total number of proposed bedrooms in the Common Amenity Housing is 30.

In accordance with Section 2.7.7 of the LUB, the automobile and bicycle parking requirements for the Common Amenity Housing were determined through the completion of a Parking Study by a qualified professional. The Parking Study determined the provision of 12 automobile stalls, 20 bike lockers, and 46 exterior covered and securable bicycle parking is sufficient for the likely occupancy scenarios. The study states that the provision of 12 vehicle stalls would likely be an oversupply under most operations of the site, while the bicycle parking would guarantee easily accessible bike parking for 46 residents. A total of 48 bicycle parking stalls are provided, which includes two stalls for the Townhouses. (See Attachment 4)

The application proposes a form of contemporary design, which includes a standard 3:12 roof pitch. The site is designed with buildings located at the front and the rear with private outdoor amenity forming a central open space. The central open space reduces the overall massing impact of the development and allows for more access to natural light when compared to standard townhouse development. Planning is therefore satisfied this regulation is met and access to light and privacy of neighbouring properties not unduly impacted.

#### 1. Maximum Density

The TPT-CR-Sub 'A' District sets the maximum density at 66 units per hectare (Section 3.18.2.12 – see Attachment 6). With a site area of 0.244 ha, the maximum number of units for this site is 16 units. The application proposes a total of 19 units; three over the total maximum number of units. This results in 77.8 units per hectare, which is 18% over the maximum density standard.

#### PLANNING DEPARTMENT POSITION

The maximum density regulation corresponds to the purpose of this district, which is to provide for residential development at low to medium densities that may include accessory dwelling units and other compatible residential neighbourhood uses. Low density and medium density are not defined in the Land Use Bylaw, therefore the listed 66 units per hectare establishes the maximum end of 'low to medium density' in the context of this district. For comparison, the Teepee Town Comprehensive Redevelopment District Subareas 'B' and 'C' does not set a maximum density, while the R4 Residential Medium Density District establishes a density range of 49 – 98 units per hectare.

The proposed density is three units over the maximum allowed in this district, however it is still within a reasonable range to be considered medium density given it is to accommodate Common Amenity Housing. This use is a type of market affordable housing is supported through the Town of Canmore Municipal Development Plan and is also directly supported through the Teepee Town Area Redevelopment Plan. As a result, Planning supports this variance.

#### 2. Building Eaveline Height

Section 3.18.2.9 of the LUB establishes the maximum building eaveline height at 7.0 m. However, Section 3.18.2.11 (see Attachment 6) allows for eaveline height to be increased to 7.5 m where Common Amenity Housing is proposed. This increase provides building design flexibility to encourage these types of developments to occur. The proposed eaveline height is 8.14 m, which is an 8.5% increase. See Figure 1 and Figure 2.



Figure 1. 1st Avenue Building Elevations with Proposed Eaveline Height Identified in Red



Figure 2. Rear Lane Building Elevations with Proposed Eaveline Height Identified in Red

#### PLANNING DEPARTMENT POSITION

The building includes a high degree of articulation, including stepping the building back, balconies, framed windows, and materials and colour variation to break up the perceived mass of the building. As a result, Planning supports the variance to increase the eaveline height to 8.14m.

#### 3. Building Step Back

Section 3.18.2.9 of the LUB requires that the front and rear facing facades of a building above the designated eaveline height are to be stepped back a minimum of 1m from the building façade below. The designated eaveline height is 7.5m. The proposed buildings do not include a step back at this height from the façade below and therefore a 100% variance is required.

#### PLANNING DEPARTMENT POSITION

A large portion of each building's front and rear façades is stepped back 0.6 m. In this case, the building step back spans from grade to eaveline and not exclusively at the top of the building from the designated eaveline height. The middle portions of each building have an eaveline that is 0.64 m above the designated 7.5m eaveline height. See Figure 3. The roof line begins to slope back from this point, with no building area being located within these portions, lessening the impact to sunlight and views to pedestrians passing by along the street or lane. Also, similar to the rationale provided for the eaveline height variance above, the buildings have a high degree of articulation, which breaks up the overall perceived mass of the building. As a result, Planning supports this variance.



Figure 3. Portion of Front Building Elevation with Building Façade Step-back Identified in Red.

#### 4. Canopy Projection

Section 2.4.3 of the LUB establishes the maximum allowable projections into yard setbacks. A canopy is permitted to project 0.61 m into the front, rear, or side yard of a residential property. The proposed development includes a canopy that projects to the rear property line and therefore a variance is required.

The purpose of the canopy is to cover the proposed bicycle parking areas in the rear yard in accordance with guidance from the Engineering Department. Covering this area ensures bicycle parking is secure and sheltered and aligns with best practice/guidelines.

#### PLANNING DEPARTMENT POSITION

The canopy is located at the center of the parcel, in the rear yard, adjacent the back lane and will have minimal impact on adjacent properties or residents living on site. Cycling will be important to the day-to-day lifestyle of residents and providing secure bicycle parking is fundamental to ensure this is successful. Planning is therefore supportive of this variance.

#### **OPTIONS FOR CONSIDERATION**

Section 687(3) (c) and (d) of the MGA provide that, in making a decision on a development appeal, the board may:

• confirm, revoke or vary the order, decision or development permit or any condition attached to any of them or make or substitute an order, decision or permit of its own;

• may make an order or decision or issue or confirm the issue of a development permit even though the proposed development does not comply with the land use bylaw if, in its opinion,

the proposed development would not unduly interfere with the amenities of the neighbourhood, or materially interfere with or affect the use, enjoyment or value of neighbouring parcels of land, and the proposed development conforms with the use prescribed for that land or building in the land use bylaw.

#### **RECOMMENDATION**

Planning recommends that the Subdivision & Development Appeal Board <u>APPROVE</u> PL20210423. Recommended conditions are included in Attachment 5.

#### **ATTACHMENTS:**

- I. Site Context
- 2. Zoning
- 3. Bylaw Conformance Review
- 4. Submitted Plans
- 5. Schedule A Proposed Conditions of Approval
- 6. Applicable Policy and Land Use Bylaw Regulations

Lauren Miller

aurec

Manager of Planning & Development

Riley Welden

Development Planner

#### ATTACHMENT I – SITE CONTEXT



Figure 1: Aerial View Location of Subject Site (looking northwest)



Figure 2: Overview of Site and Adjacent Uses



Figure 3: View looking northwest at corner of  $13^{th}$  street and  $1^{st}$  Avenue



Figure 4: View looking southeast down 1st Avenue

#### **ATTACHMENT 2 - ZONING MAP**

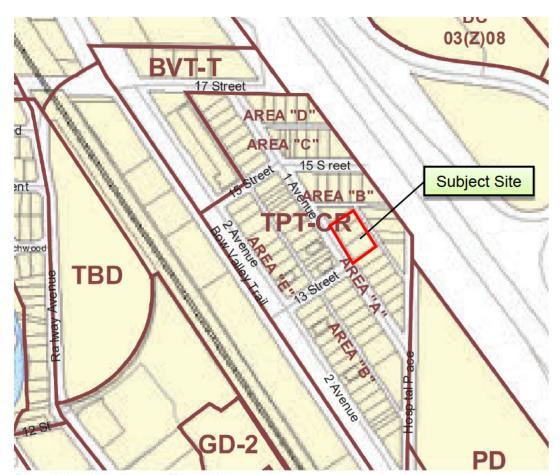


Figure 1: Land Use District (Zoning) Map

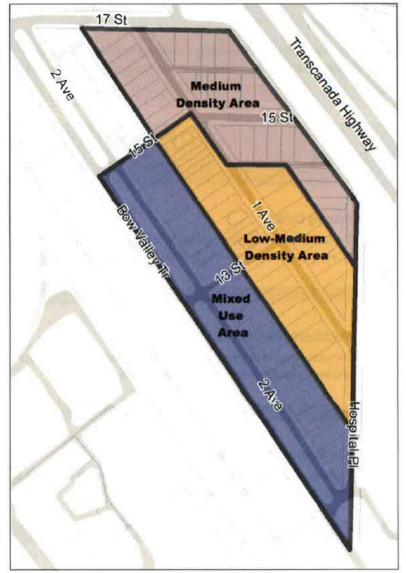
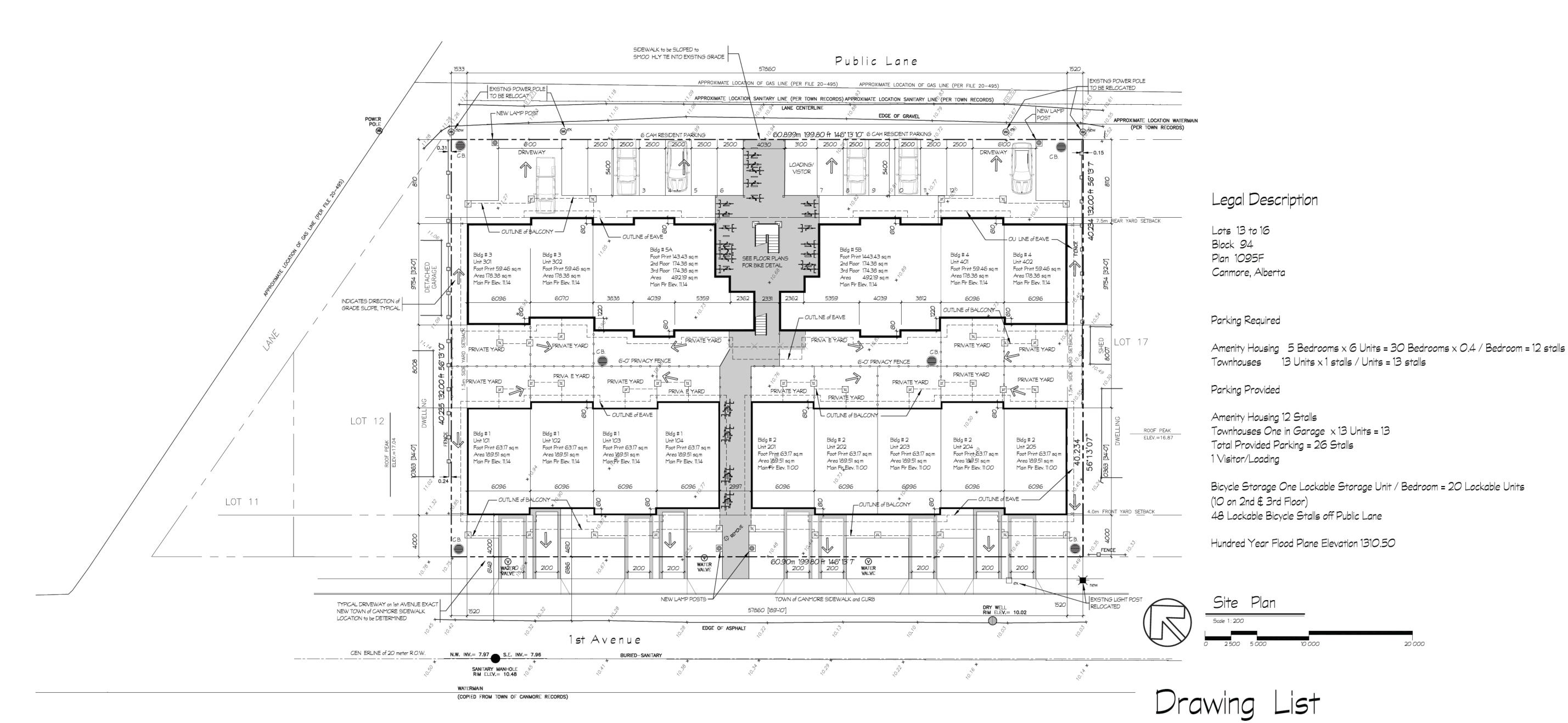


Figure 2: Teepee Town Area Redevelopment Plan Land Use Concept

#### **ATTACHMENT 3 - BYLAW CONFORMANCE REVIEW**

REQUIREMENT	BYLAW 2018-22	PROPOSED	VARIANCE
Maximum Density	66 units/ha	77.8 units/ha	yes I I.8 units/ha
Max Floor Area Ratio (FAR)	N/A	N/A	N/A
Front Yard Setback	4.0 M	4.0 M	No
Side Yard Setback (North)	1.5 M	1.5 м	No
Side Yard Setback (South)	1.5 M	1.5 м	No
Rear Yard Setback	7.5 M	7.5 м	No
Max Building Height	I0 M	9.97 M	No
Max Building Eaveline Height	7.5 M	8.14 M	Yes 0.64 m
BUILDING STEP BACK ABOVE EAVELINE	lm	0м	YES I M
SITE COVERAGE	51%	46.6%	No
Landscaping Area Trees Shrubs	40% 49 49	42.2% 49 49	No No No
Parking			
Townhouse Vehicle Parking Town House Bicycle Parking	13 Units = 14 Vehicle Parking Stalls 0 Long Term Bicycle Stalls 2 Short Term Bicycle Stalls	13 Units = 14 Vehicle Parking Stalls 0 Long Term Bicycle Stalls 2 Short Term Bicycle Stalls	No No No
Common Amenity Housing	As per Parking Study	12 Vehicle Parking Stalls 48 Exterior Bike Parking Stalls 20 Bike Lockers	
Canopy Projection into rear yard	0.61M	0м	YES <b>7.5</b> M





## Area Calculations

	Garage	Foot Print	1st Floor	2nd Floor	3rd Floor
Building 1	81.90	252.70	170.80	252.70	252.70
Building 2	102.37	315.87	213.50	315.87	315.87
Building 3	40.95	118.92	77.97	118.92	118.92
Building 4	40.95	118.92	77.97	118.92	118.92
Building 5a		143.43	134.40	178.41	178.41
Building 5b		143.43	134.40	178.41	178.41
	266.17	1,093.27	809.04	1,163.23	1,163.23

Total Building Area = 3,135.50 sq.m

Site Coverages

Site Area 2,450 sq.m

Building Footprint 1,093.27 = 44.6%

Survey Plan by McElhanney

A.1 Site Plan

A.2 Building '1 and 2' 1st and 2nd Floor Plans

N3 Building '1 and 2' 3rd Floor and Roof Plans

A.4 Building 1 and 2' Elevations

A.5 Building '3, 4 and 5' 1st and 2nd Floor Plans

A.6 Building '3, 4 and 5' 3rd Floor and Roof Plans

Building '3, 4 and 5' Elevations

A.8 32 ft Townhouse Large Scale Floor Layouts

A.9 34 ft Townhouse Large Scale Floor Layouts

A.10 Large Scale Elevation Detail

L.1 Landscape Plan

NOTE:

SEE ATTACHED RENDERINGS FOR EXTERIOR LIGHTING NFORMATION

Elbra Design Grade

ARCHITECTURE + SINTERIORS

CANMORE

A



Seal & Permit

6
5
4 Revised DP Submission
Added Bike Racks
Feb 14/22
3 Revised DP Submission Feb 7/22
2 Revised DP Submission Jan 30/2
1 DP Submission Oct25/2
No. Description Date
Drawing History

Bald Eagle Peaks Chalets

1:200

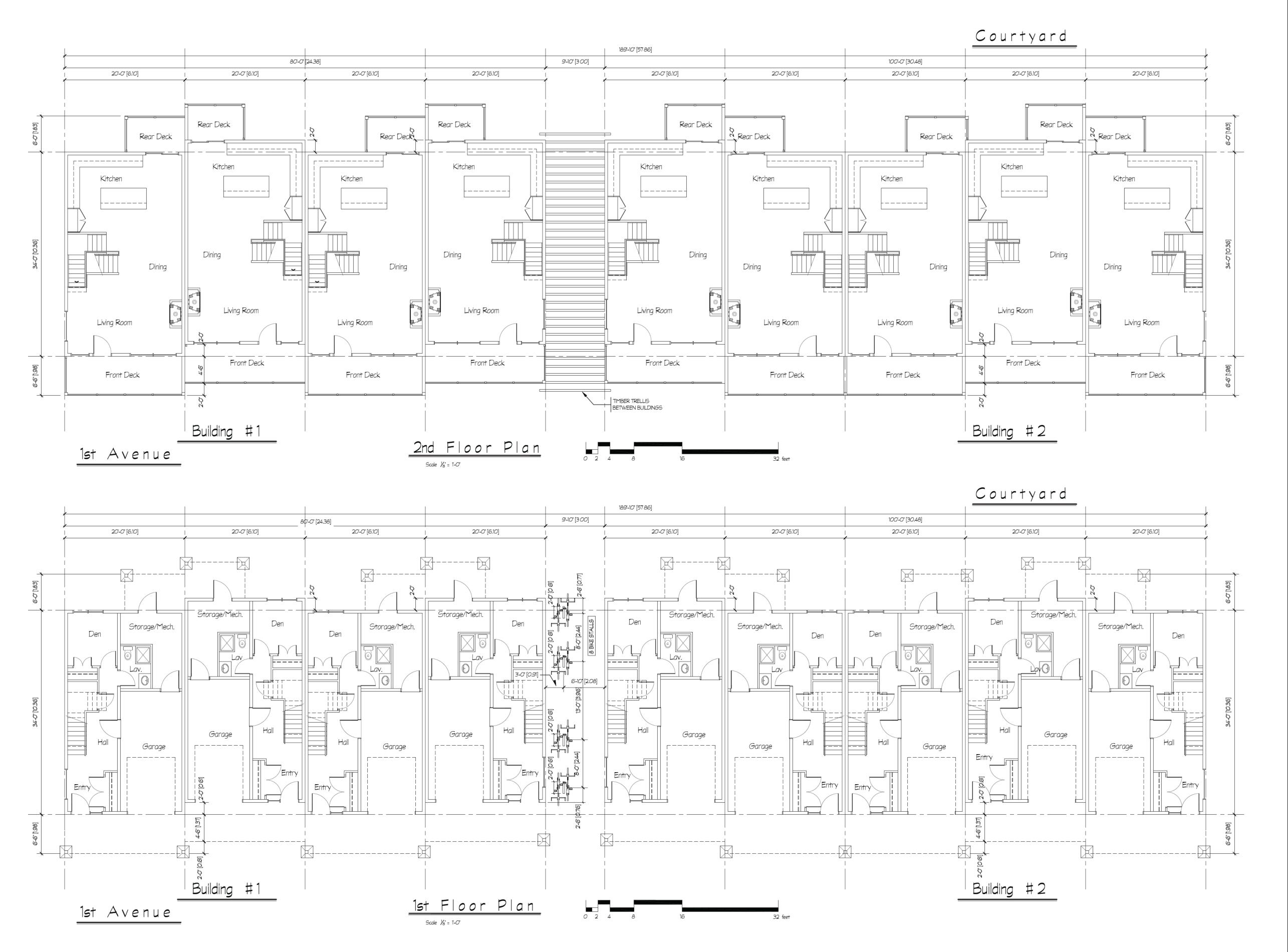
1st Ave Canmore Aberta


Drawing Title

Site Plan

Project Number 2021-02



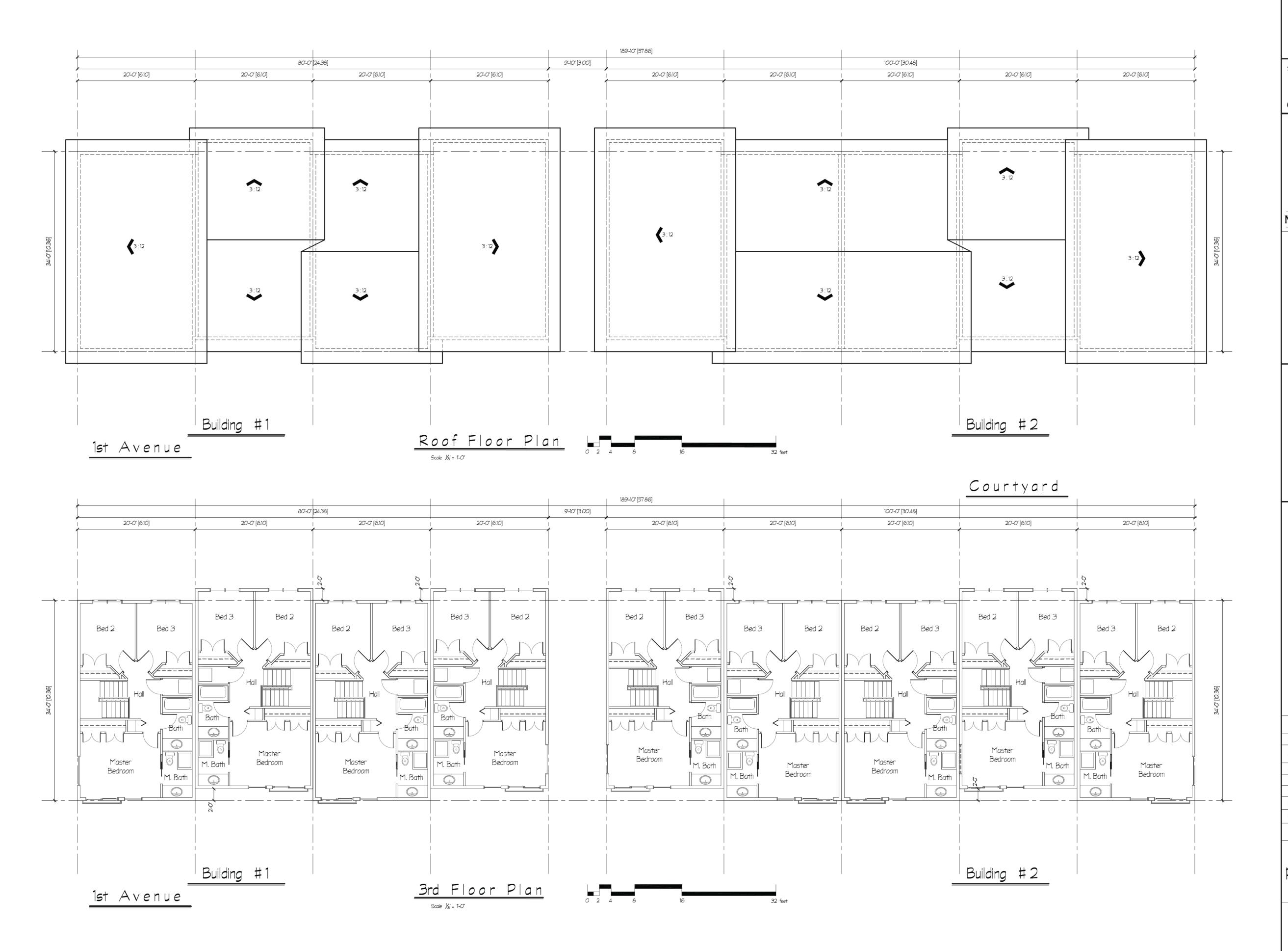





1st & 2nd

Floor Plans

2021-02

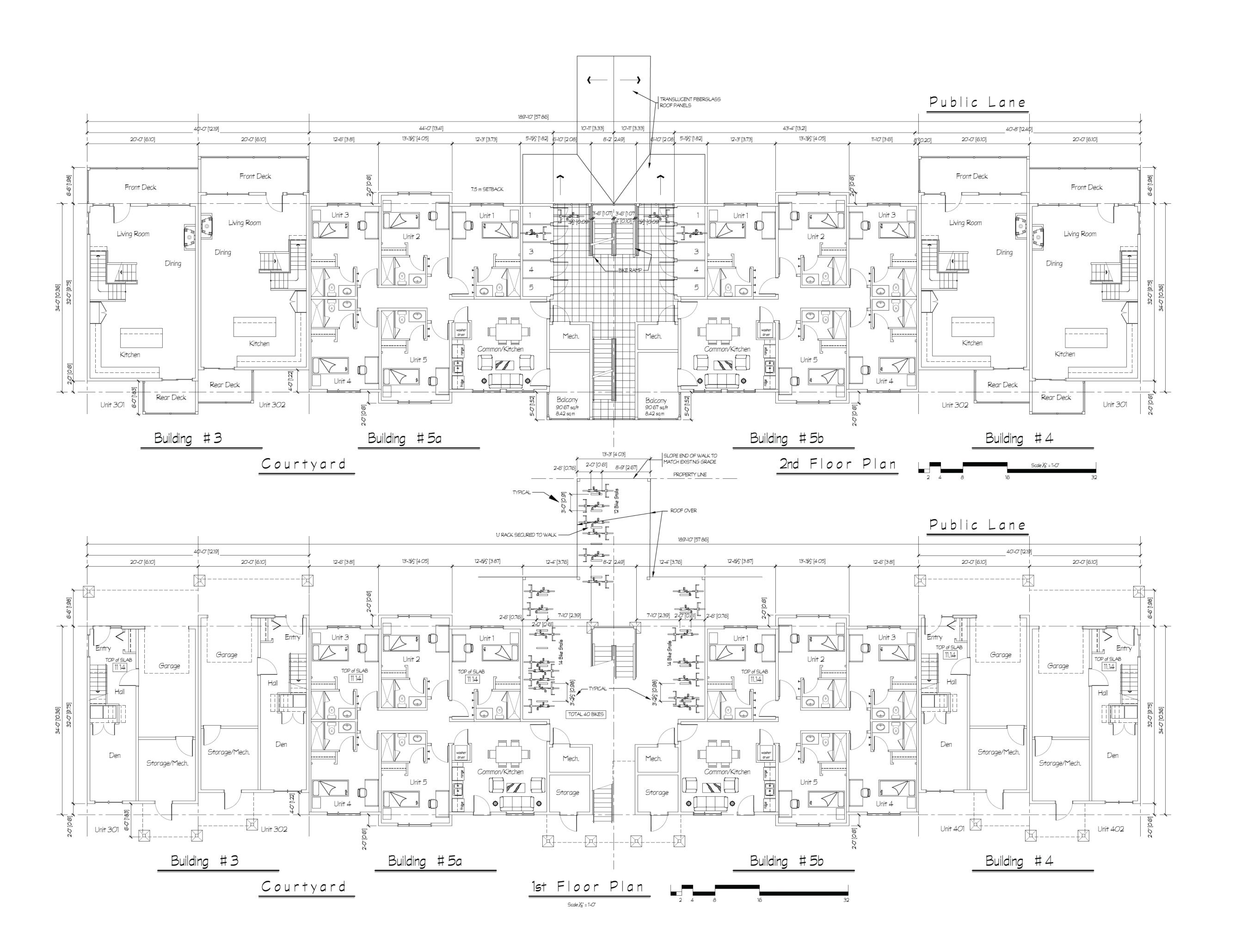





Roof Plans

2021-02







ARBUS MOUNTAIN HOMES

Seal & Permit

Revised DP Submission
Added Bike Racks
Revised DP Submission
Revised DP Submission
Revised DP Submission
DP Submission
Oct25/21
No. Description
Date

Drawing History

Scale

1/8" = 1" - 0"

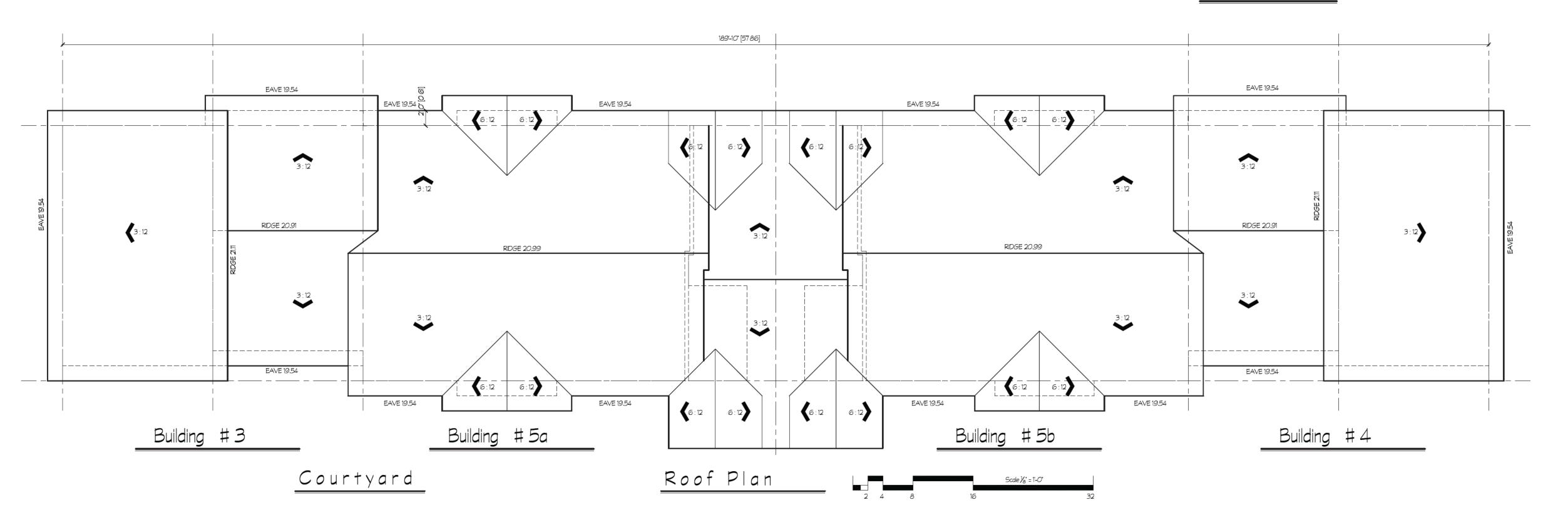
Bald Eagle Peaks Chalets 1st Ave Canmore Aberta

Bldg 3, 4 and 5
1st and 2nd
Floor Plans

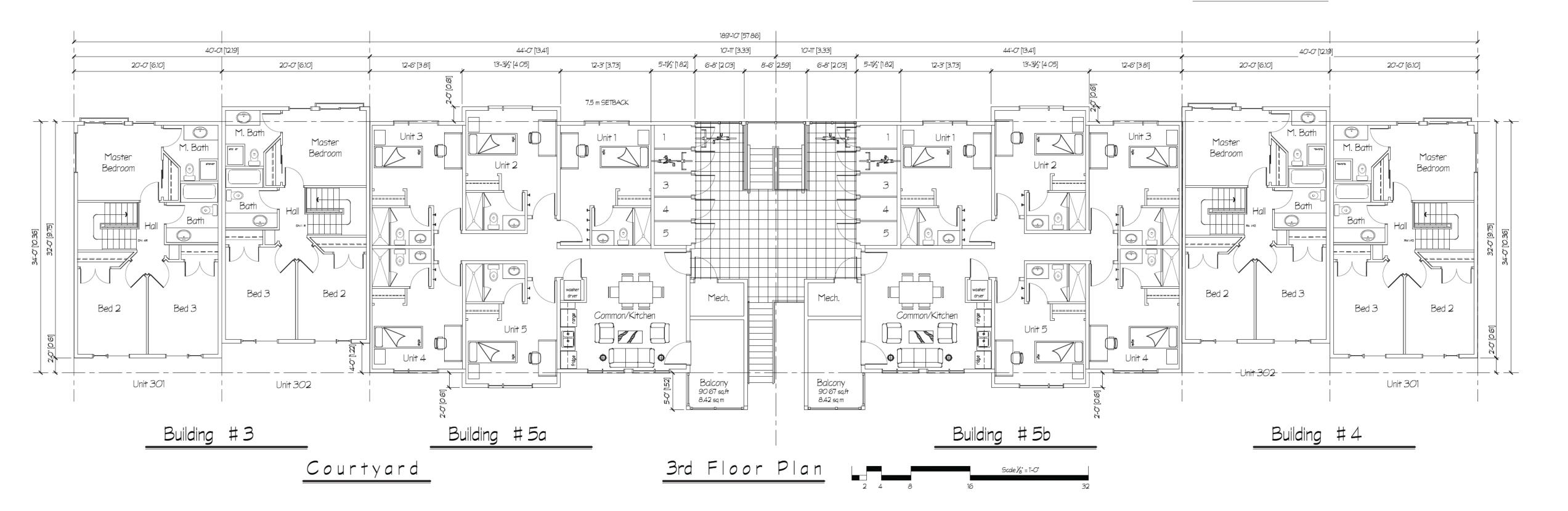
Project Number 2021-02


A-5

## Public Lane









6		
5		
1	Revised DP Submission	
4	Added Bike Racks	Feb 14/22
3	Revised DP Submission	Feb 7/22
2	Revised DP Submission	Jan 30/22
1	DP Submission	Oct25/21
No.	Description	Date

Drawing History

Scale 1/8" = 1" - 0"

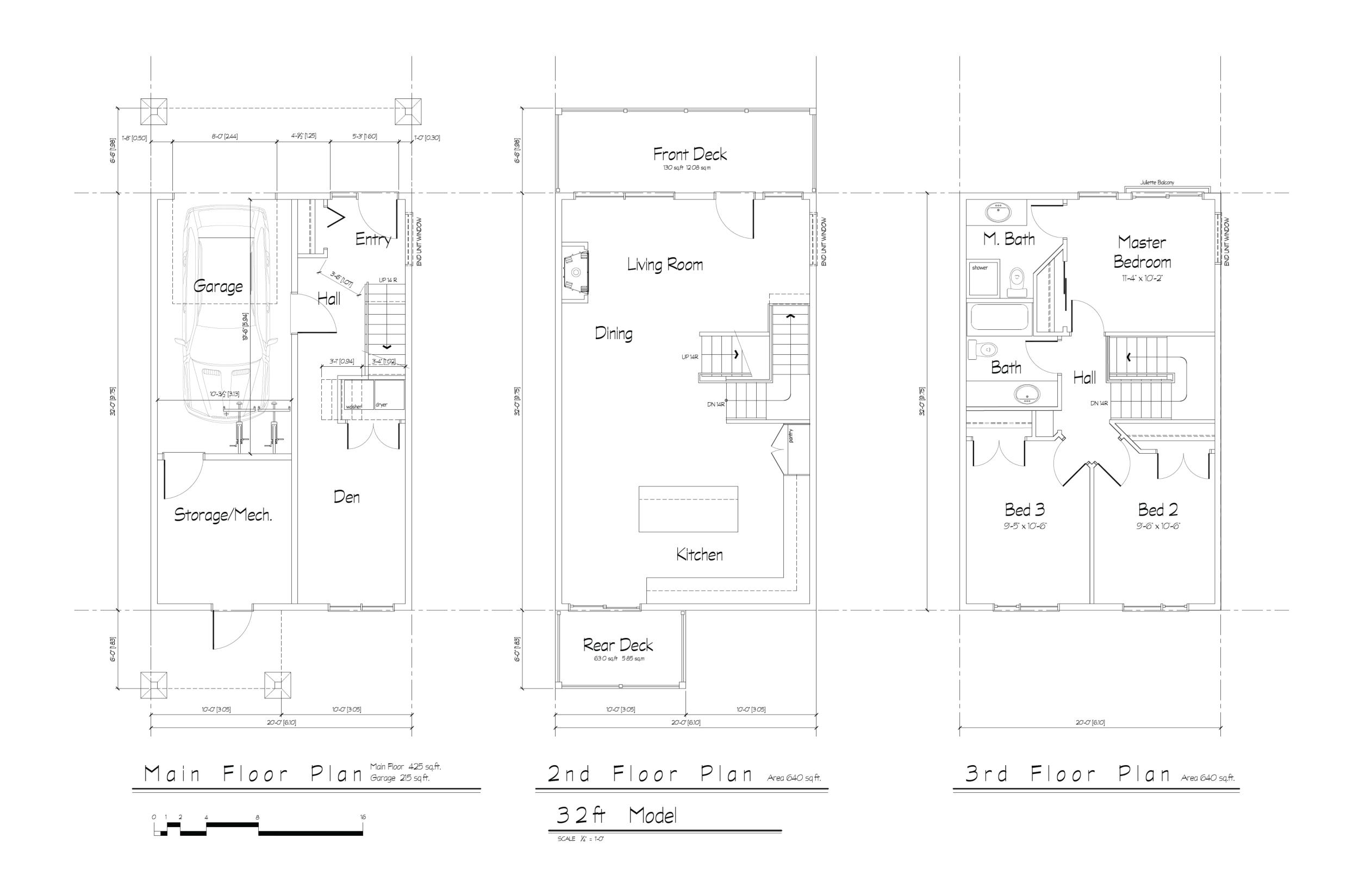
Bald Eagle Peaks Chalets 1st Ave Canmore Aberta


Bldg 3, 4 and 5
3rd Floor and
Roof Plan

Project Number 2021-02

Drawing Number








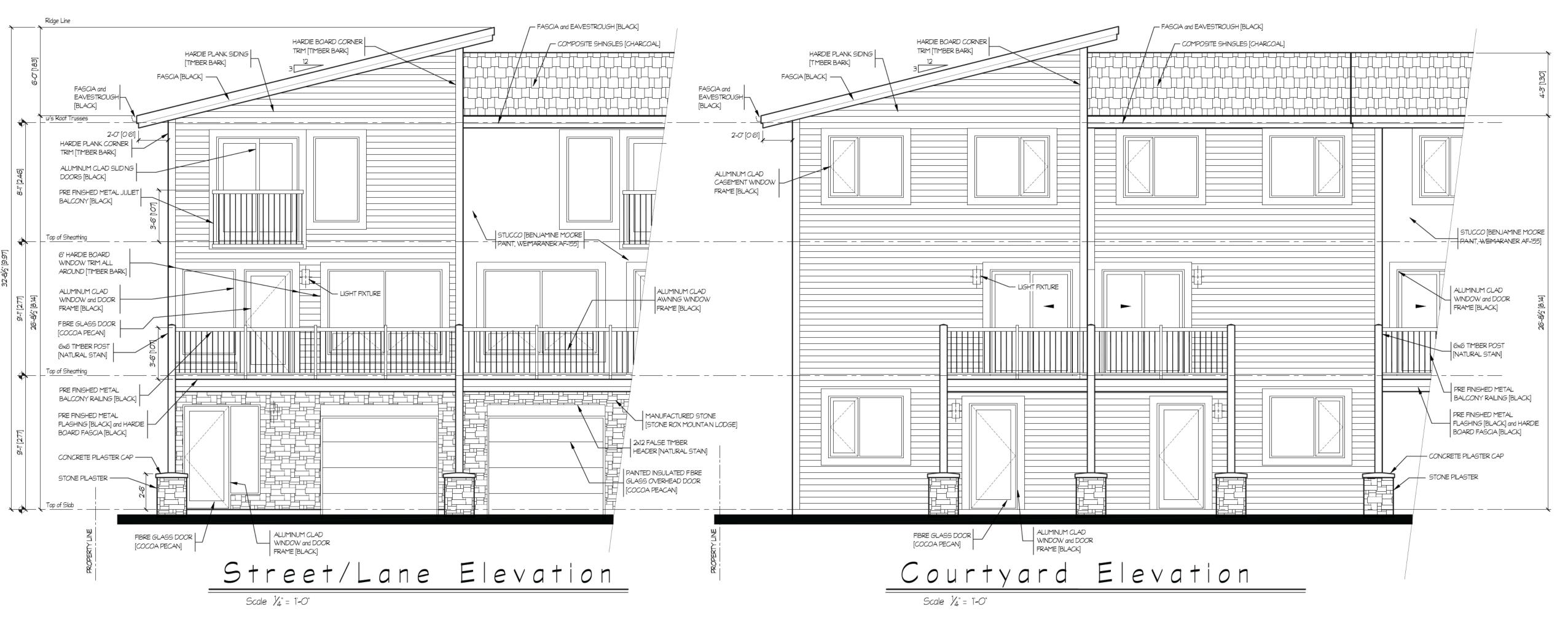
2021-02

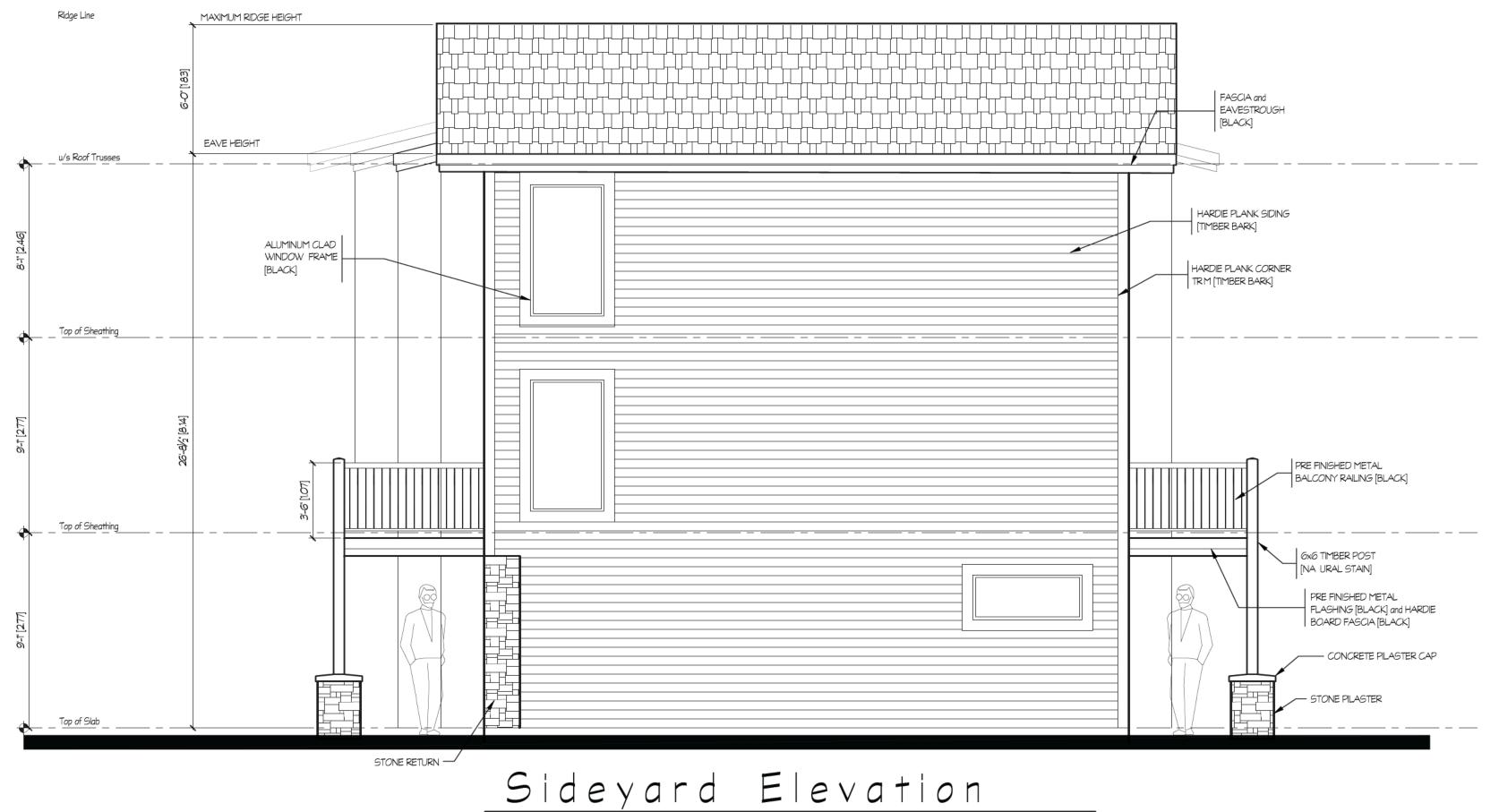




**34** 

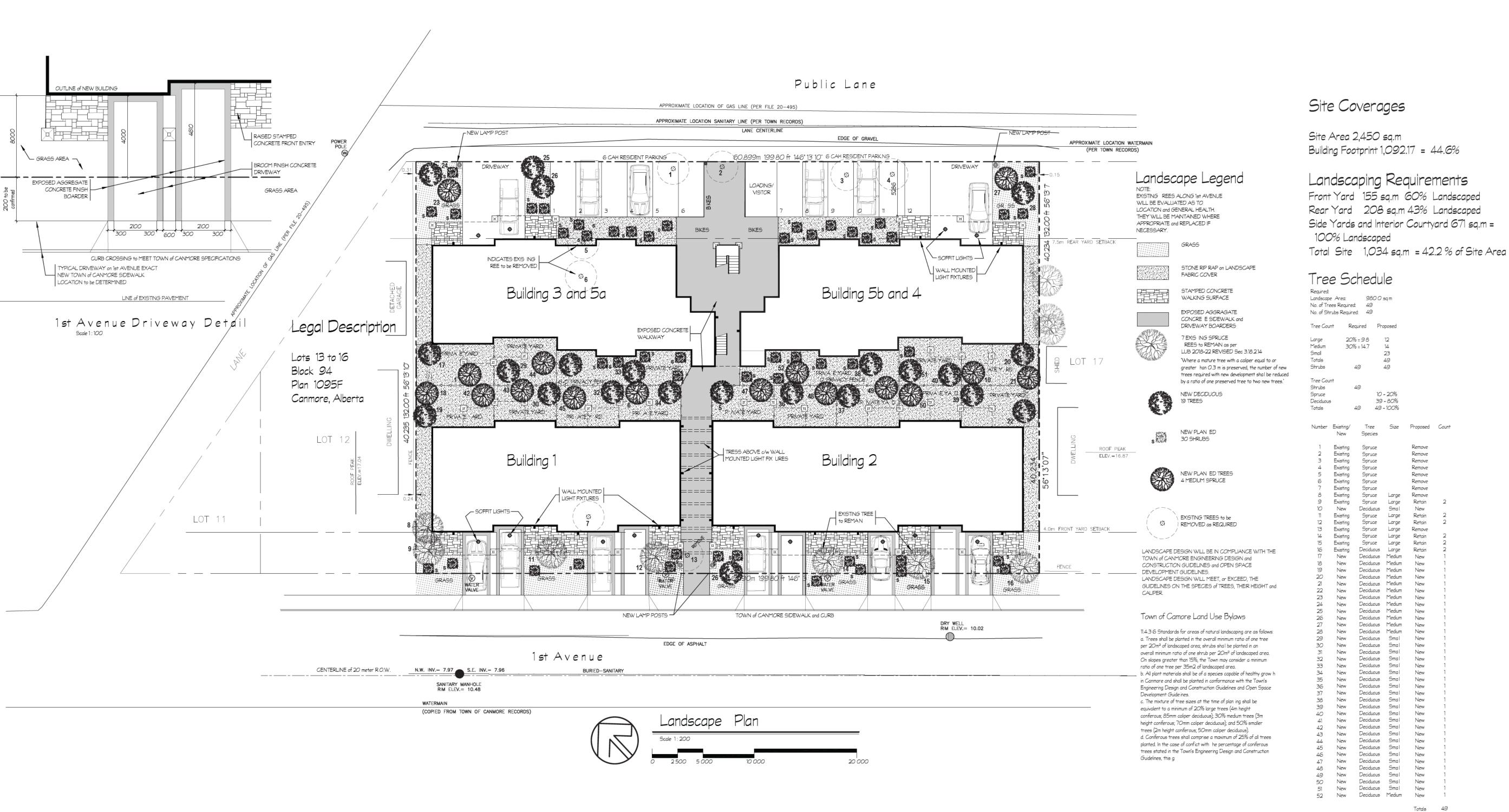
2021-02





CANMORE **ARBUS** MOUNTAIN HOMES Seal & Permit Revised DP Submission Added Bike Racks Revised DP Submission Revised DP Submission DP Submission Oct25/21 Drawing History 1/8" = 1" - 0" Bald Eagle Peaks Chalets Canmore Aberta Large Scale Elevation Detail 2021-02

A-



Rear Yard 208 sq.m 43% Landscaped Side Yards and Interior Courtyard 671 sq.m = CANMORE

**ARBUS** MOUNTAIN HOMES

Seal & Permit

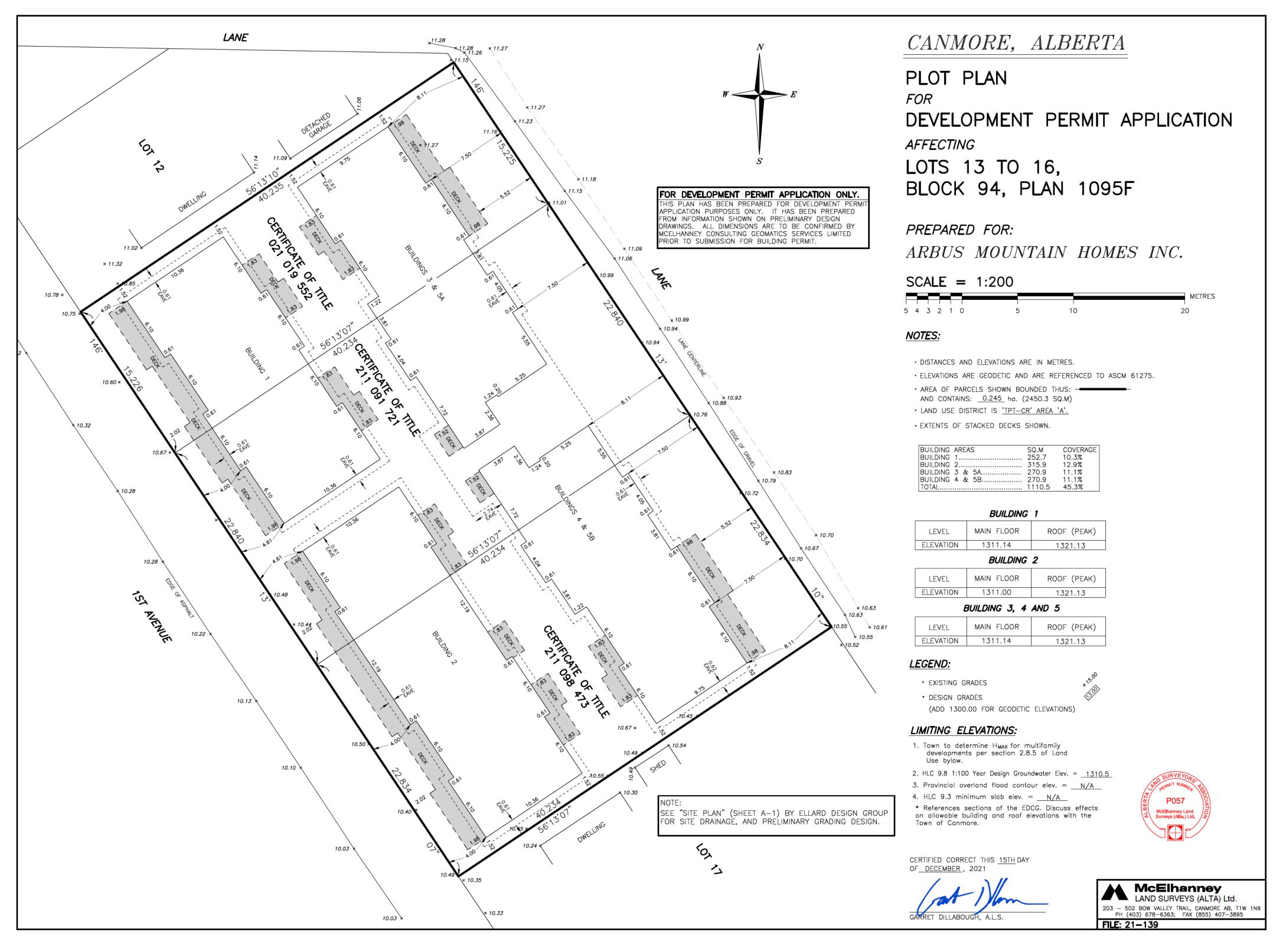
Revised DP Submission Added Bike Racks Revised DP Submission Revised DP Submission Oct25/21 DP Submission No. Description Drawing History

Bald Eagle Peaks Chalets

1:200

Canmore Aberta Drawing Title

Project Number 2021-02 Drawing Number



















# **EXTERIOR SITE LIGHTING**



1st Avenue Fronting Buildings Exterior Lighting



Rear Lane Fronting Buildings Exterior Lighting



View from 1st Avenue Looking Through Internal Pathway



View from Rear Lane Looking At Stairwell and Landings



View of Rear of Buildings and Open Space

### ATTACHMENT 5 - SCHEDULE A - CONDITIONS OF APPROVAL

# **SCHEDULE A**

### CONDITIONS OF APPROVAL

**DEVELOPMENT PERMIT No.:** PL20210423

LAND USE DISTRICT: TPT-CR District

APPROVED USE(S): 13 TOWNHOUSE UNITS

**6 COMMON AMENITY HOUSING UNITS** 

1. MAXIMUM DENSITY,

2. MAXIMUM EAVELINE HEIGHT,

**APPROVED VARIANCE(S):** 3. MINIMIMUM BUILDING STEP BACK

4. MAXIMUM CANOPY PROJECTION

LEGAL ADDRESS: PLAN 1095F

BLOCK 94

THAT PORTION OF LOT 15 WHICH LIES TO THE SOUTH EAST OF THE NORTH WEST 25 FEET

THEREOF AND ALL OF LOT 16

PLAN 1095F BLOCK 94

LOT 14 AND THE NORTH WESTERLY 25 FEET

THROUGHOUT OF LOT 15

PLAN 1095F BLOCK 94 LOT 13

### **APPROVED VARIANCES TO LAND USE BYLAW 2018-22**

- 1. Section 3.18.2.12 Maximum Density: Increase maximum density from 66 units per hectare to 77.8 units per hectare.
- 2. Section 3.18.2.11 Maximum Eaveline Height: Increase maximum eaveline height from 7.5 m to 8.14 m.
- 3. Section 3.18.2.9 Required Building Step Back Above Eaveline: Allow no minimum step back above the eaveline for the front and rear facades of all buildings from the required minimum 1.0 m.
- 4. Section 2.4.3 Maximum Permitted Canopy Projection into the Rear Yard: Allow the canopy to project to the rear property line from the 0.6 m maximum permitted projection.

# **STANDARD CONDITIONS:**

- 1. Prior to the release of the Development Permit, the applicant shall enter into a Development Agreement with the Town of Canmore to do the following:
  - a. construct or pay for the construction of the municipal improvements, infrastructure and services required by the development, which may include but shall not be limited to:
    - Transportation;
    - Water;
    - Sanitary;
    - Storm; and
    - Fire
  - b. pay the off-site levies imposed by the Off-Site Levy Bylaw; and

- c. provide security in accordance with the Engineering Design and Construction Guidelines (EDCG) to ensure the terms of the Development Agreement are carried out.
- 2. All construction associated with the approval of this Development Permit shall comply with the regulations of the Land Use Bylaw (LUB) 2018-22, unless otherwise stated under the approved variances section of this document.
- 3. All construction associated with the approval of this Development Permit shall comply with the Town of Canmore Engineering requirements as outlined in the Engineering Design and Construction Guidelines (EDCG).
- 4. All construction associated with the approval of this Development Permit shall comply with the Tree Protection Bylaw and ensure all tree protection measure are appropriately put in place prior to the development of the site, where determined necessary by the Town of Canmore Parks Department.
- 5. All construction, landscaping and exterior finishing materials are to be as shown on the approved plans and other supporting material submitted with the application.
- 6. Any trees, shrubs or other plant material installed as part of the landscaping plan which may die or are blown over, shall be replaced on an ongoing basis, prior to receipt by the developer of a Development Completion Certificate.
- 7. Any roof top mechanical apparatus, including chimneys and vents, shall be screened to the satisfaction of the Development Authority.
- 8. Access to the site for emergency vehicles shall be to the satisfaction of the Manager of Emergency Services.
- 9. All signs shall require a separate development permit.
- 10. **No occupancy** shall be permitted until an Occupancy Certificate has been issued by the Town of Canmore.

### **SPECIFIC CONDITIONS:**

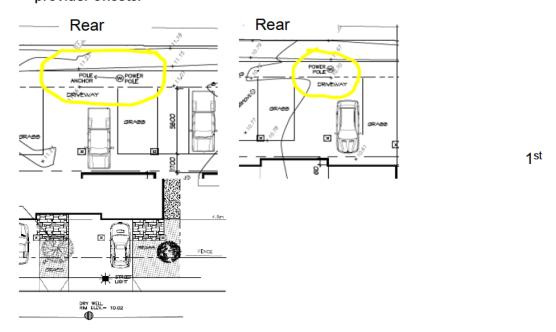
- The applicant shall provide security to the Town of Canmore to ensure the
  completion of the project, in the form of cash or an irrevocable Letter of Credit. The
  amount should be equal to or no less than 1.25 (125%) of the estimated project costs
  for the project for landscaping and all hard surfacing, paving; and, site servicing; both
  to the satisfaction of the Town. The Letter of Credit shall be supplied at the time of
  the signing of the Development Agreement, and shall be in a format acceptable to the
  Town of Canmore.
- 2. The Developer shall pay off site levies according to the approved bylaw adopted by Council at the time of the signing of the Development Agreement. The Development Agreement shall specify the manner of the payment of these monies and all other relevant fees and contributions as determined by approved Town of Canmore policy(ies).
- 3. The Developer shall submit and follow their approved Construction Management Plan. The construction management plan submitted shall be followed through all stages of construction. If any problems arise where the Town Bylaws are being violated, a Stop Work Order will be delivered without warning and all construction shall cease until all problems have been rectified to the satisfaction of the Town of Canmore.
- 4. The Developer is required to provide a minimum of 25 vehicle parking stalls (plus 1

visitor/loading stall), **20** long term bicycle stalls and **48** short term bicycle stalls as shown more or less in the approved plans to the satisfaction of the Development Officer. The Developer shall provide **1** visitor/loading stall in the location indicated in the approved plans. All on-site parking stalls, and loading spaces shall be graded and paved to dispose of drainage to the satisfaction of the Development Officer.

- 5. The Developer shall provide landscaping generally in accordance with the approved landscaping plan.
- 6. The Developer agrees to comply with the requirements for enhanced green construction, and that the development will be 1-10% better than the current NECB in place at the time of development as outlined in Section 11 Green Building Regulations of the Land Use Bylaw.
- Commitments expressed in the Developer's Sustainability Screening Report become
  conditions of approval upon the signing of this Schedule A and will be included in the
  development agreement.
- 8. No plant material is permitted between 0.0m and 1.5m from the building.
- 9. Unless permission is granted by the Town of Canmore, snow clearing shall be handled on-site. No snow shall be pushed onto publicland.
- 10. The Developer shall screen any mechanical equipment or vents to the satisfaction of the Development Officer.
- 11. The Developer has requested the use of the Town of Canmore's solid waste services for this development. The Developer acknowledges and agrees to pay a levy and then a monthly fee, as established by and to satisfaction of the Town of Canmore, for use of this service.

### PRIOR TO THE RELEASE OF THE DEVELOPMENT PERMIT CONDITIONS:

12. Prior to the release of the Development Permit, the Developer shall submit updated plans showing the relocation of street light within 1st Avenue and the power poles and associated pole anchors in the rear lane, as shown below, to a location that ensures the infrastructure does not conflict with minimum vehicle parking stall/driveway offsets and dimensions in accordance with the Town of Canmore Engineering Design and Community Guidelines and other applicable utility provider offsets.



13. Prior to the release of the Development Permit, the Developer shall submit updated drawings showing the location and dimensions of the required 48 exterior,

sheltered and lit bicycle parking stalls and the 20 required bike lockers, in accordance with the Town of Canmore Engineering Design and Construction Guidelines and to the satisfaction of the Engineering Department.

14. **Prior to the release of the Development Permit**, the Developer shall pay the following variance fees:

Four (4) approved variances:

Discretion limited in Land Use Bylaw 1@ \$370.00 = \$370.00 Discretion not limited in Land Use Bylaw 3@ \$200.00 = \$600.00 TOTAL FEES PAYABLE: \$970.00

- 15. **Prior to the release of the Development Permit** the Developer shall pay \$835 per unit, collected through the Development Agreement, as a levy for use of the Town of Canmore's solid waste services.
- 16. **Prior to the release of the Development Permit** the Developer shall submit revised drawings showing additional architectural elements to frame the townhouse entrances/doorways. The architectural elements will be to the satisfaction of the Development Officer.

# PRIOR TO THE RELEASE OF THE BUILDING PERMIT AND COMMENCEMENT OF CONSTRUCTION CONDITIONS:

- 17. **Prior to the release of the building permit**, the Developer shall consolidate Lot 13, Block 94, Plan 1095F; and Lot 14 and the north westerly 25 feet throughout of Lot 15, Block 94, Plan 1095F; and that portion of Lot 15 which lies to the south east of the north west 25 feet thereof and all of Lot 16, Block 94, Plan 1095F to the satisfaction of the Development Officer.
- 18. Future changes are being planned for the roadway network in Teepee Town, consistent with the Town's Integrated Transportation Plan. Features of the new design will include traffic calming and improved conditions for walking and cycling. This work will involve reconstruction of the road right-of-way and changes to elevations on 1st Avenue and the lanes surrounding the site, which will inform grading on the site and tie-ins to private property. **Prior to the release of the building permit**, the Developer shall:
  - Ensure the site frontage is tied back to the existing cross-section at either end
    of the frontage to function in the interim until the remainder of the roadway
    is built to the new standard; and
  - b. Undertake detailed design and construction of a 1.8m sidewalk, curb and gutter, boulevard, and streetlighting to fit in with the future streetscape and tie this development into the neighbourhood along the 1<sup>st</sup> Avenue frontage of the site. Driveway interface with the roadway must be a rolled curb.

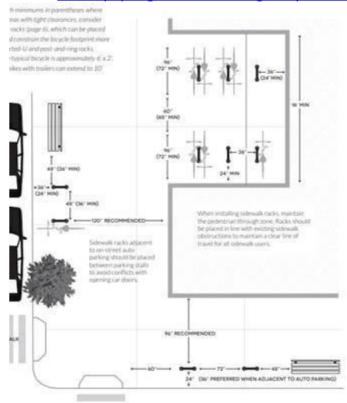
Detailed design including ground floor elevation shall be to the Satisfaction of the Town of Canmore Engineering Department.

- 19. **Prior to the release of the building permit,** the Developer shall submit a revised site plan showing the location/designated areas for snow storage onsite to the satisfaction of the Development Officer and Town of Canmore Engineering Department.
- 20. **Prior to the release of the building permit**, the Developer shall submit revised drawings showing all private utilities and/or infrastructure is located within the site and not the road right-of-way and is a minimum 0.5m away from any sidewalk or driveway. These drawings shall be to the satisfaction of the Town of Canmore Engineering Department.
- 21. The applicant must provide a detail for interior and exterior bicycle parking stalls, indicating dimensions and spacing, prior to the release of a Building Permit and

subject to approval by the Engineering Department.

All bicycle parking facilities shall be installed in accordance with the "recommended" (not minimum) dimensions presented in the Association of Pedestrian and Bicycle Professionals Essentials of Bike Parking guidelines. Inverted U racks are recommended, 'rim bender' style bicycle racks are not permitted.

www.apbp.org/resource/resmgr/Bicycle Parking/EssentialsofBikeParking FINA.pdf



- 22. **Prior to the release of the building permit**, the Developer shall submit detailed drywell design drawings to the satisfaction of Town of Canmore Engineering Department.
- 23. Prior to the release of the building permit, the Developer shall submit detailed grading and servicing drawings to the satisfaction of Town of Canmore Engineering Department.
- 24. **Prior to the release of the Building Permit**, an updated servicing design narrative will be provided showing the calculated design flows for both water and sanitary sewer. The design narrative to state that designs are to be in accordance with the Town of Canmore, Engineering Design and Construction Guidelines to the satisfaction of the Town of Canmore Engineering Department.
- 25. Prior to the release of the Building Permit, the Developer shall submit a Stormwater Management Design narrative. The design narrative to state that designs are to be in accordance with the Town of Canmore, Engineering Design and Construction Guidelines to the satisfaction of the Town of Canmore Engineering Department.
- 26. **Prior to the release of the Building Permit**, the Developer shall submit addressing in accordance with the Town's Civic Addressing Protocol.
- 27. **Prior to the release of the Building Permit,** the Developer shall provide lighting details as required by, and in conformance with Land Use Bylaw 2018-22 and to the satisfaction of the Development Officer.
- 28. **Prior to the release of the Building Permit**, the Developer shall provide a preconstruction energy report estimating the energy efficiency of the development using the current NECB.

# PRIOR TO OCCUPANCY AND OPERATION CONDITIONS:

29. **Prior to occupancy**, the Developer shall provide evidence that the building achieved between 1-10% better than the current NECB in place at the time of development as outlined in Section 11 Green Building Regulations of the Land Use Bylaw.

### ATTACHMENT 6 - APPLICABLE POLICIES & REGULATIONS

### **Town of Canmore Municipal Development Plan**

### **Section 2.3 Growth Phasing**

### Affordable Housing

2.3.1 The development and construction of affordable market and non-market housing opportunities within existing and new neighbourhoods is supported in order to ensure Canmore remains an inclusive and diverse community.

### **Section 5 Affordable Housing**

### Goals:

- **1.** To encourage the provision of affordable housing in various types, tenures and densities to meet the demands of an inclusive community.
- **2.** To provide access to a range of safe and secure affordable housing that allows for both ownership and rental opportunities.
- **3.** To integrate affordable housing throughout the town.
- **4.** To cooperate with local businesses and the construction and development industry in finding innovative solutions to provide affordable housing for employees.
- **5.** To remove barriers and facilitate development of affordable housing according to needs and demand.

### 5.1 General Affordable Housing Policies

### **Housing Variety**

5.1.1 Land use policies and other initiatives that encourage a wide range of affordable housing types, tenures and densities should be supported.

# 5.3 Market Affordable Housing

5.3.4 Private initiatives to create additional seasonal and permanent employee housing opportunities should be supported by the Town.

### 6.1 Neighbourhood Residential

# **Housing Variety**

6.1.5 Multiple-unit residential developments should generally be dispersed throughout neighbourhoods to provide for a mix of housing types in all areas.

# Teepee Town Area Redevelopment Plan

### Section 4.1.2 Low – Medium Density Area

### **Supported Built Forms:**

Accessory dwelling unit, duplex house, townhouse, stacked townhouse

### **Policies**

Uses

- To maintain the residential character of this area, uses will be restricted to residential housing with limited accessory uses such as home occupations and bed and breakfasts.
- Accessory dwelling units and common amenity housing shall be supported in this area of Teepee Town. Development incentives may be used to encourage these uses.

### Site Design

- 3. Flexibility should be given to the placement of new buildings on parcels.
- 4. Preserving existing mature trees shall be encouraged.
- Access and parking for residential development shall be from the lane. When this is not feasible, driveways and parking may be allowed in the front yard when they are designed to complement the streetscape.

### **Building Design**

- 6. The Town-wide architectural requirements will be applicable to development in Teepee Town.
- 7. Contemporary architectural styles may be permitted when they meet the intent of the town-wide architectural requirements.
- 8. Buildings shall face and address the street or streets and include prominent entrances.
- 9. Duplicate or very similar buildings shall not be allowed adjacent to one another.

# **Land Use Bylaw**

### Section 3.18.2 Sub District A (Teepee Town Comprehensive Redevelopment District)

### **Maximum Density:**

3.18.2.12 The maximum density shall be 66 units per hectare. Up to two <u>Attached Accessory Dwelling Units</u> shall be excluded from this maximum.

### **Maximum Eaveline Height:**

3.18.2.11 The maximum building height and site coverage may be increased as shown in Table 3.18.2-1. The building height increase cannot be combined with the building height increase as allowed pursuant to Section 8.4.2.3.

Table 3.18.2-1			
Unit Type	Increase Criteria	Maximum Site Coverage	Maximum Building Height
Common Amenity Housing	None	51%	10 m, not exceeding 7.5 m at any eaveline
Duplex	Two Accessory Dwelling Units	51%	10 m, not exceeding 7.5 m at any eaveline
Townhouse and Townhouse, Stacked	One Accessory Dwelling Unit	51%	10 m, not exceeding 7.5 m at any eaveline

### **Building Step-back:**

- 3.18.2.8 Any portions of the building above the designated eaveline height shall step back as follows:
  - a. Front and rear facing facades: a minimum of 1 m from the building façade below.

### **Maximum Canopy Projection:**

Table 2.4-1 Maximum permitted residential projections in yard setbacks

Structure	Front yard	Rear yard	Side yard	
Air conditioning equipment	None	None	None	
Bay Window that does not increase the floor area	1 m	1 m	None	
Canopy [2020-16]	0.61 m	0.61 m	0.61 m	
Cantiliver on the principal dwelling	1 m	1 m	0.61 m	
Chimneys	0.61 m	0.61 m	0.61 m, but in no cases closer than 1.2 m to the property line	
Eaves, sills, gutters	0.61 m	0.61 m	0.61 m	
	An additional 0.3 m where extending beyond a cantilever on a Detached Dwelling or Duplex Dwelling.			
Patio	1 m into waterbody setback [2021-24]     Full projection for all other setbacks [2021-24]			
Stairways and landings greater than 0.61 m above grade, leading to the principal dwelling	3 m	3 m	1 m (into one side yard only, where the stairs/landings are 2 m or less above grade)	
Uncovered balconies, Uncovered decks and porches less than 4m above grade [2020-16]	2 m	2 m	None	
Mechanical venting	0.61 m	0.61 m	0.61 m	

Applicant Submission Arbus Mountain Homes Dale Hildebrand



17 MacDonald Place Canmore AB Canada T1W 2N1

403-869-6200

dale@arbusmtnhomes.com

April 13, 2022

Subdivision and Development Appeal Board Canmore Civic Center 902 7 Avenue Canmore, Alberta T1W 3K1

Attn: Katy Bravo Stewart via email: <a href="mailto:sdab@canmore.ca">sdab@canmore.ca</a>

Re: Subdivision & Development Appeal Board Hearing 1330, 1338, 1342 1st Avenue Plan 1095f, Block 94 that Portion of Lot 15 which lies to the SE of the NW 25 feet thereof and all of Lot 16 Plan 1095f, Block 94 Lot 14 and the NW 25 feet throughout of Lot 15 Plan 1095f, Block 94, Lot 13

13 Townhouse Units and 6 Common Amenity Housing Units Development Maximum Density, Maximum Eave Line Height, Maximum Canopy Projection in Rear Yard, and Building Stepback Variance

Appeal against an approval by the Canmore Planning Commission

# **Introduction**

My name is Dale Hildebrand, and I am the president of Arbus Mountain Homes Inc. We are a local builder and real estate developer in Canmore. Arbus owns the properties at  $1330 - 1^{st}$  Ave,  $1338 - 1^{st}$  Ave and  $1342 - 1^{st}$  Ave. We have been issued development permit PL20210423 by the Town of Canmore, with approval from Canmore Planning Commission (CPC), subject to 39 conditions, all of which we intend to meet. Development Permit PL20210423 has been appealed by a group of neighbours (the Appellants).

We provide the following written submissions and request the opportunity to present additional information orally during the hearing on April 21st. Assisting us with our oral presentations to the SDAB will be Kristen Faber. P.Eng., Transportation Planning Engineer, who can speak to parking and traffic issues, and Kathleen Elhatton Lake, legal counsel.

### **Appellants**

We met with three representatives of the Appellants on April  $4^h$  - Ms. Aleks Schantz; Ms. Tara van Kessel and Mr. Sean Hennessey, all residents at  $1401 - 1^{st}$ . Ave. The Appellants have advised that they are willing to withdraw their appeal if we substitute the Common Amenity Housing units with additional townhome units. Unfortunately, the Development Authority has advised that changes to the issued Development Permit PL20210423 are not possible at this stage of the development process.

We note that the Appellants did not expressed their concerns to the CPC during the public hearing held on February 23, 2022.

We submit that the Appellants are not as concerned with the Town of Canmore's *Land Use Bylaw 2018-22* (LUB) variances granted; rather, their concerns are with the development of Common Amenity Housing units in their neighbourhood. Their concerns expressed to us include inadequate parking and "less favourable" neighbours who could occupy employee accommodation units.

### **Parking**

With respect to parking, the study prepared by WSP (Attachment A) states that 12 dedicated stalls for the proposed six employee accommodation units (30 bedrooms, or 0.4 parking stalls/bedroom) is adequate. The study also notes that nearly identical units at the Peaks of Canmore currently utilize only 0.175 parking stalls/bedroom. This evidence is corroborated by two large Canmore employers who state that only 10% to 15% of their employees require parking stalls. We submit that the number of parking stalls proposed is more than adequate.

### **Density**

The proposed development hinges on increasing the 66 units/HA density from the LUB default for a 4-unit Townhouse development (4-plex) with Accessory Dwelling Units (ADUs) (permitted use), to Townhouse (permitted use) without ADUs, and Common Amenity Housing (discretionary use). As communicated to the CPC, the increased density is required to make the proposed employee accommodation viable.

As we advised the CPC, we could have developed four 4-plex units. Attachment B provides a comparison of the proposed development with the development of four 4-plex units. The development of four 4-plexes with eight ADUs would result in higher density than the proposed development. Many of the Appellants complaints are applicable to either development option. The 4-plex units; however, would not have required CPC approval.

### **Employee Accommodation**

Our understanding of the LUB is that there are no restrictions on who can reside in a residential dwelling. For example, a group of non-family related individuals can own or rent a residential unit and share common facilities like kitchens, living rooms, bathrooms and bedrooms. What the LUB does provide is concessions for the development of residential units that can accommodate Common Amenity Housing and Employee Housing. For Teepee Town Area "A", the development of Common Amenity Housing allows for concessions as outlined in LUB Table 3.18.2-1. These concessions are consistent with Town of Canmore policies to encourage these type of housing developments.

While development permit PL20210423 provided for Common Amenity Housing, we made a commitment to the CPC that we would only sell or lease the Common Amenity Housing units to employers, who in turn provide housing for their employees, and make these conditions binding in the condominium bylaw provisions. Hence, the proposed development will be restricted to employee accommodation. Please see Attachment C, correspondence to the Appellants, outlining these commitments.

We submit that employee accommodation is prevalent in Teepee Town, and has been for many years. Teepee Town is an area of Canmore where employers and investors/developers have purchased homes for employee accommodation and where employees have rented accommodations. The close proximity to downtown and many tourist and retail related businesses makes Teepee Town an ideal location, and is why the Town of Canmore revised the Teepee Town Area Redevelopment Plan (ASP) and LUB to allow for densification and Common Amenity Housing in this neighbourhood.

# **Employees as Neighbours**

With respect to the Appellants concerns with employees being "less favourable" neighbours, we conducted a significant amount of research before applying to the Town of Canmore on May 29, 2021

for this development. Our research indicated that resort and retail type employees tend to require four types of housing as they progress through their careers. These steps were outlined in our application letter to the Development Authority:

We have invested considerable resources to interview and survey potential employers on their amenity housing needs. In general, there are several types of amenity housing that employers are seeking:

- 1. Short term dorm style accommodation, shared kitchen facilities and bathrooms, typically for newer / entry level employees
- 2. Medium term single room accommodation, shared kitchen facilities and bathrooms, typically for newer / entry level employees, 1 or 2 employees per room
- 3. Longer term single room accommodation, shared kitchen facilities, private bathroom, storage facilities, typically for employees 6 months +, single employee or 2 employees cohabitating
- 4. Longer term shared accommodation, 1 to 3 bedrooms, shared kitchen facilities, typically for employees 1 year + (these type of accommodation is typically provided by existing housing stock apartment condos, townhomes, older homes, etc.).

Our proposed development is targeted at more mature and less transient employees seeking stage 3 type accommodation.

A significant portion of the existing neighbourhood is currently being utilized to house employees. Groups of 2 to 6 employees renting the main or basement level of a home, sharing common kitchen, living and bathroom spaces, with private bedrooms. The Appellants advised that they have no concerns with these arrangements, and have lodged no complaints due to noise, etc. The proposed employee accommodation will be no different from the existing, except that there will be greater incentives and controls in place to manage noise and other issues, and the proposed development will be complaint with current building codes and be more energy efficient.

### **Employers**

Our research indicated that most of the larger employers in the Bow Valley provide, or want to provide, employee accommodation, as a condition of employment. Unlike the *Residential Tenancies Act* that requires a 90-day notice period to evict a "less favourable" tenant / employee who cause issues, contracts between the employer and the employee can result in loss of employment and swift eviction.

We submit that Canmore is facing a housing crisis. Housing was the key issue in the last municipal election. The Provincial government has a stated mandate to increase tourism in Alberta. Canmore employers are telling us it is increasingly difficult to find employee housing, and the cost of employee housing keeps increasing.

Many Canmore employers have purchased housing for their employees to use. The Job Resource Center published in 2019 a <u>Staff Housing Guide</u> as a resource to employees.<sup>1</sup> On pages 46 to 66 there are listings for larger Canmore employers along with a description of the type of housing they provide, most of which is standard housing stock, i.e., single family homes, condominium units and apartments, as shared accommodation for groups of employees.

As the selling price of homes in Canmore increases, some of these employers are electing to sell or redevelop their properties. More importantly, investors/developers who were renting to employees are also electing to sell or redevelop, all of which is reducing the housing stock available for employee accommodation in Canmore. The housing crisis is getting worse. Please see Attachment D for recent statistics on single family home prices in Canmore.

-

<sup>&</sup>lt;sup>1</sup> https://issuu.com/jobresourcecentre/docs/housing project 2019 english vf 7 w

### **Town of Canmore Policy Alignment**

The Mayor of Canmore has struck a task force to address the employee accommodation crisis in Canmore. Attachment E provides correspondence from the Mayor, provided with his permission. Our proposed project was cited as an example of the type of housing the task force supports to address the employee accommodation crisis.

From the start of our discussions with the Development Authority we were clear that we would not pursue employee accommodation without the Town of Canmore's support. The Town of Canmore's mandate to encourage the development of employee housing is outlined in the <u>Municipal Development Plan</u>, Bylaw 2016-03 (MDP). Please see Attachment F for an extract of the relevant section. In particular the MDP states the following goals:

- 1. To encourage the provision of affordable housing in various types, tenures and densities to meet the demands of an inclusive community.
- 2. To provide access to a range of safe and secure affordable housing that allows for both ownership and rental opportunities.
- 3. To integrate affordable housing throughout the town.

The polices applicable to the proposed project include:

- Land use policies and other initiatives that encourage a wide range of affordable housing types, tenures and densities should be supported.
- Affordable housing should be integrated and distributed throughout Canmore's neighbourhoods, with preference given to locations within reasonable walking area of the Town Centre, commercial and mixed use areas, or transit stops.
- Alternate or less stringent architectural design standards for affordable housing will be allowed where the development remains complementary to the neighbourhood in which it is located.

We submit that the proposed development is aligned with the goals and polices outlined in the MDP.

The CPC was supportive of our proposal and Commissioners complemented us on taking the initiative to bring forward a partial solution to the employee accommodation crisis.

Additional support was provided in the <u>Canmore Planning Commission Staff Report</u> for the proposed development for application PL20210423, presented to the CPC on February 23, 2022, under the Background section, referring to the MDP and the ASP.

We note that Canmore Town Council gave approval for first reading for a proposed Common Amenity Housing and Employee Housing development on April 5, 2022.<sup>2</sup> The major and all councilors were supportive of this proposed development. Administration's presentation noted the Town's critical housing needs and the loss of supply in the Teepee Town area. Please see Attachment G. These comments are consistent with our submissions.

The Job Resource Centre publishes the <u>LABOUR MARKET REVIEW</u> with germane information on the local labour market. From the most recent publication, we note that 51% of the jobs posted in Banff offer staff accommodation, compared to only 20% in Canmore.<sup>3</sup> Employers in Canmore have advised us that the lack of suitable housing is impacting their ability to offer employee accommodation, hire employees and remain economically viable.

### **LUB Variances**

The proposed development has four LUB variances:

<sup>&</sup>lt;sup>2</sup> https://www.youtube.com/watch?v=bOlybof4gGc

<sup>&</sup>lt;sup>3</sup> https://www.jobresourcecentre.com/s/Spring-LMR-2022-FINAL.pdf

#### 1. Maximum Density

As noted, the LUB Teepee Town Area "A" contemplates a 4 unit Townhouse development (4-plex) on standard 50' x 132' lots for a density of 66 units/HA. The sketch below was presented to the CPC and notes the density in the area of the proposed development:



The project was designed to provide graduated density from 66 units/Ha in Area "A" to unlimited density in Area "B". We note that the residence at  $1401 - 1^{st}$  Ave., including the 3 ADUs, has a density of 107 units/HA. Our proposed development will not have any ADUs.

If we were to build four 4-plex units with 8 ADUs the density would be 90 units/Ha.

We submit that an increased density along 1<sup>st</sup> Avenue from 66 to 73 units/Ha will not have a significant impact on massing against the street, as shown in the illustration below:





This is the key variance granted by the Development Authority and approved by the CPC to provide employee accommodation. Without this variance, employee accommodation is not viable.


#### 2. Building Eaveline Height

This variance allows for lower slope roofs, which allow us to meet the maximum building height required under the LUB. As presented to the CPC, we are proposing a courtyard between the front and back buildings. The courtyard will provide for private, fenced amenity spaces, desirable areas that cannot be accommodated with 4-plex units.



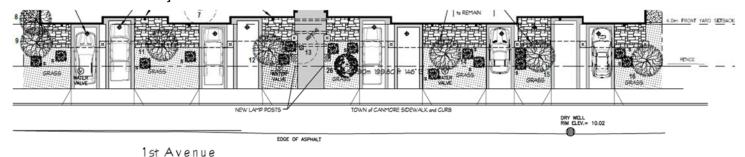
The following illustration shows the proposed development with the eve height variance compared to a 4-plex building without the eve height variance. We submit that the courtyard will provide significantly more day light and have significantly less impact on adjacent properties:





### 3. Building Step Back

We submit that section 3.18.2.9 of the LUB that requires the front and rear facing facades to be set back a meter is intended to primarily reduce the mass of 4-plex type buildings against the street. Our development has 0.6 m articulations between the units, and we are required to develop about 3 meters of Town of Canmore property in front the units with a sidewalk and landscaping. This will enhance and increase the front setback lessening any impact from the reduced façade articulations.



4. Canopy Projection

This variance is required to meet the Development Authority imposed requirement for more covered bicycle parking stalls. The proposed canopy will be relatively unobtrusive in the ally:



We understand that the LUB variances in Development Permit PL20210423 can be confirmed if the proposed development does not unduly interfere with the amenities of the neighbourhood and materially interfere with or affect the use, enjoyment or value of neighbouring parcels of land.<sup>4</sup>

We submit that the requested variances will not have impact on the amenities of the neighbourhood – the streets, sidewalks, streetlights, parks, water and sewer services, etc. will not be impacted. We will, however, be improving the amenities of the neighbourhood with the development of landscaping and sidewalk on Town of Canmore property, installation of another fire hydrant and contributing financially to the development of additional recycling and waste management infrastructure and other services covered under off-site levies. We also intend to pay for upgrades to FortisAlberta's electrical system in the ally and pursue rooftop community solar.

We designed the proposed development to minimize any negative impacts on neighbouring properties. For the properties across the street on 1<sup>st</sup> Ave., we submit that the development of nine townhomes vs. eight units in 4-plexes has no materially different effect. The underutilized side setbacks between 4-plex buildings can be used for living spaces and allow for a wider pedestrian friendly breezeway. The streetscape illustration below shows the two options.





As noted above, the proposed courtyard is a positive for adjacent properties allowing for more day light and reduced massing. This will particularity true for the property at 1344 – 1<sup>st</sup> Ave, which is on a triangle shaped corner lot:

<sup>&</sup>lt;sup>4</sup> Municipal Government Act, s. 687(3)(d)



For the properties to the west and north in Area "B", the <u>minimum</u> density will be 66 units/Ha, or 4-plexes on 50' lots. It is anticipated that the actual density of these properties will be much higher, like the proposed development at 1413 Mountain Ave (96 units/Ha, or 144 units/Ha with ADUs).<sup>5</sup> We also anticipate that several of the future adjacent developments in Area "B" will contain Common Amenity Housing.

### **LUB Discretionary Use**

Townhomes are a permitted use in the district and Common Amenity Housing is a discretionary. We submit that the proposed Common Amenity Housing is compatible the neighbourhood, with current and anticipated neighbouring uses and wholly appropriate for the proposed location.

As discussed above, the proposed location of the employee accommodation will be directly adjacent to high density Area "B" developments, and ½ a block from the TransCanada highway. Teepee Town has a long history of providing housing for employees, most of which will be displaced in the coming years with redevelopment. The proposed development will be a part of the solution by providing safe and modern employee accommodation options with stricter rules to minimize any impacts on the neighbours.

The location of the proposed employee accommodations will be non-adjacent to other Area "A" properties to further minimize any impacts. We submit that residents on either side of the proposed development and across 1st Avenue will not be materially impacted, and certainly not to a degree that Development Permit PL20210423 be revoked.

### Summary

We submit that the employee accommodation proposed under Development Permit PL20210423 is in the public interest, represents sound planning principles, is consistent with the policy direction of the Town of Canmore and the intent of the MDP and LUB; all to encourage the development of "income appropriate" housing in Canmore.

We also submit that the Appellants concerns with "less favourable" neighbours, parking and increased density are unfounded and request that the appeal be denied, and development permit PL20210423 confirmed.

<sup>&</sup>lt;sup>5</sup> LUB s. 3.18.2.12 excludes up to two ADUs from the density determination for Teepee Town Area "A"

Please contact me at 403-869-6200 or <a href="mailto:dale@arbusmtnhomes.com">dale@arbusmtnhomes.com</a> if you require any additional information.

Sincerely,

Arbus Mountain Homes Inc.

 $W. \ Dale \ Hildebrand, \ P.Eng., \ M.B.A.$ 

President



#### **MEMO**

TO: Andy Esarte, P.Eng.

FROM: Kristen Faber. P.Eng.

COPY: Dale Hildebrand, P.Eng., MBA

SUBJECT: Arbus Mountain Homes - Bald Eagle Peaks Chalets Parking Assessment

DATE: February 18, 2022 (version 2)

Version 1 of this memo was originally submitted on October 4, 2021. This version has been updated to reflect changes to the site plan and to include a local scan of another amenity housing project located in Canmore and its parking supply.

### BACKGROUND

Arbus Mountain Homes is developing a 19 unit condo facility on 1st Avenue in Canmore, Alberta, called the Bald Eagle Peaks Chalets.

The site includes 4x 30 ft condo units, 9x 34 ft units and 6 amenity housing units. The Town of Canmore does not have a specific parking rate for amenity housing/employee housing facilities. The purpose of this memo is to establish and recommend an appropriate parking generation rate for this housing type in Canmore and identify the required number of vehicle and bicycle parking stalls to support this housing.

### SITE CONTEXT AND PLAN

This site is a proposed infill medium density housing facility located north of 13th Street, on 1st Avenue in Canmore, Alberta. The surrounding land is primarily single-family detached housing. 1st Avenue is a narrow paved cross section with no sidewalks or bike facilities. There are wide gravel shoulders in some areas that are used for parking.

Attachment 1 includes the updated Site Plan (Drawing Number A-1 dated February 14, 2022). Building 5 (A and B) are the Amenity/Employee Housing building. The recommended floor layout for Building 5 is shown on Drawing Numbers A-5 and A-6.

The Amenity/Employee Housing design includes one floor plate with three stories, including a common kitchen flanked by five units that each have private bathrooms. These units are planned to accommodate one resident each but may accommodate two. The total employees accommodated may therefore range between 30 and 60 employees, though the higher end is unlikely and would represent more transient residents.



The proposed site plan includes a total of 12 vehicle parking stalls for the amenity housing building, one common visitor/loading stall, 20 bike lockers and 48 ground level exterior covered and securable bike parking stalls, 46 of which are allocated to the Amenity/Employee Housing and two to the Townhomes. Each Townhouse unit has one parking stall in the attached garage, and the potential for one temporary vehicle parking space in the driveway. This provides some form of parking for a total of 39 vehicles and 68 bicycles.

### COMPARABLE AMENITY HOUSING PARKING RATES

#### JURISDICTIONAL SCAN

WSP completed a jurisdictional scan of parking rates for amenity and employee housing, focusing on similar sized resort and mountain communities. Typical comparable land uses considered included hostels, high density residential and other vacation uses. However, a review of most of these rates identified likely assumptions about car usage to be higher than expected for both the Canmore context and the type of residents anticipated in this shared/ancillary/employee housing type. Three Canadian communities had specific Boarding House/Employee Housing uses that are more comparable. Table 1 summarizes vehicle parking rates from Revelstoke, BC, Vernon, BC, and Jasper, AB. Vernon, BC also identified bicycle parking rates.

VEHICLE PARKING MUNICIPALITY

Table 1 Jurisdictional Scan Parking Rates

LAND-USE

MUNICIPALITY

Revelstoke, BC	Boarding, Lodging or Rooming Houses <sup>[1]</sup>	(2) for each boarding house plus, (1) for each (2) rented sleepingunits	N/A
Vernon, B.C.	Employee Housing (Dormitory) <sup>[2]</sup>	(0.5) stalls per sleeping unit <sup>[3]</sup> . In addition to the above total required spaces for a development, (1) additional parking space shall be provided and designated visitor parking for every (7) sleeping units	Class I <sup>[4]</sup> : 0.5 per dwelling units
Jasper, AB	Staff Hostel or Boarding House	At least (1) space for every (3) beds	N/A

<sup>[1]</sup> Boarding, Lodging or Rooming House means a dwelling in which more than (2) sleeping units are rented, with or without meals being provided, to more than 2 and not exceeding 5 persons, other than members of the family of the lessee, tenant, owner, and excludes the preparation of meals within the rented suites.



- [2] Employee Housing (Dormitory) means a building in which sleeping units are provided by and regulated by an employer for occupancy by employees. An employee housing, dormitory must contain communal kitchen and dining facilities but shall not permit the preparation of meals within any sleeping unit.
- [3] Sleeping unit means a sleeping room not equipped with self-contained cooking facilities, providing accommodation for guests, residents or employees
- [4] Class 1: Bicycle parking that is provided for residents, students, or employees of a development. It is intended for the long-term parking of bicycles and includes racks, railings, lockers, individual garages or carports for each dwelling unit, or other structurally sound devices designed to secure one or more bicycles in an orderly fashion

#### ITE PARKING RATES

WSP also reviewed the Institute of Transportation Engineers (ITE) Parking Generation Manual (5th Edition) for comparable parking rates. The ITE Manual does not include any boarding or employee housing rates. However, a comparable rate that could be considered is the "Affordable Housing" type, the description of which is included in Appendix 3. This housing type includes an average rate of 0.3 parking stalls per bedrooms in a dense multi-use urban location.

#### LOCAL SCAN

WSP has been advised by the applicant that a similar development currently exists in Canmore, called the Peaks of Canmore, located at 1451 Palliser Trail. The development has eight amenity housing units consisting of five bedrooms each. WSP contacted the Peaks of Canmore property manager on February 18, 2022 to confirm the amount of parking allocated to the amenity housing units. Based on this conversation it was indicated that each unit is permitted to rent a maximum of two parking stalls; however, the number of parking stalls actually provided to the tenant(s) depends on the supply available at the time of request (i.e. two parking stalls can be requested, but there may not be two parking stalls available at the time of the request). Currently, there are only seven parking stalls allocated to the eight amenity housing units. The maximum amenity housing parking and the current parking at the Peaks of Canmore is summarized in Table 2.

Table 2 Peaks of Canmore Amenity Housing Parking

	MAX. PARKING	CURRENT PARKING
	2 Stalls / Unit (5 Bedrooms)	7 Stalls / 8 Units (40 Bedrooms)
Peaks of Canmore	OR	OR
	0.40 Stalls / Bedroom	0.175 Stalls / Bedroom

### REQUIRED PARKING STALLS

Required parking for both vehicles and bicycles are summarized in Table 3 and are based on the above summarized rates in Table 1. This table identifies the low end to the high end of beds. The low end is based on the assumption of six units with five rooms each, and each room housing only one bed. At the high end, there is a possibility of six units with five rooms each, each room



housing two beds. For the uses which identify a "sleeping unit" as the rate factor, we have assumed that each room is a sleeping unit.

Table 3 Required Vehicle and Bicycle Parking Based on Jurisdictional Scan

HOUSING OPTIONS	# OF ROOMS (IF TWO BEDS PER ROOM)	VEHICLE PARKING GENERATION			BICYCLE PARKING GENERATION
		Revelstoke	Vernon	Jasper	Vernon (Class 1)
Based on Jurisdictional Scan	30 (60)	21	19	10 (20)	15

Based on the jurisdictional scan, parking requirements range from 10 to 21 stalls for both single and double-occupancy rooms.

Based on the ITE Trip Generation rate for affordable housing, the required number of parking stalls would be nine. The rate is not specific to how many beds are included per bedroom, but may be upwards of 18 stalls required at the high end if all rooms are double occupied.

Using the parking rates from the local scan (Table 2), the required parking at the subject site is summarized in Table 4.

Table 4 Required Vehicle Parking Based on Local Scan

#### VEHICLE PARKING GENERATION

	# OF ROOMS	BASED ON MAX	BASE ON CURRENT
	(IF TWO BEDS	PARKING RATE (0.4	PARKING RATE (0.175
	PER ROOM)	STALLS/BEDROOM)	STALLS/BEDROOM)
Based on Local Scan	30 (60)	12 (24)	5 (11)

When looking at the maximum parking rate, 12 parking stalls are required based on the number of bedrooms. If the bedrooms are double-occupied, then up to 24 parking stalls may be required. The amount of amenity housing parking proposed at the subject site exceeds what is currently provided at the Peaks of Canmore using the max parking rate, whether or not the bedrooms are double occupied. In addition, the subject site is closer to amenities (e.g. grocery stores, downtown Canmore, etc.) than the Peaks of Canmore which may result in a higher proportion of tenants choosing to walk/bike rather than use a personal automobile.

### INTEGRATED PARKING MANAGEMENT PLAN

The Town of Canmore, through the Integrated Transportation Plan puts a high value on a transition to multi-modal transportation facilities and a complete streets transformation for the



community. As part of this plan, the Town has established targets to increase the non-auto mode share in the community to 40% transit, walking and cycling.

The Integrated Parking Management Plan (IPMP) is part of the implementation for this goal. Exhibit 11 in the IPMP identifies minimum parking requirement adjustment factors that illustrate opportunities to reduce existing parking requirements where reasonable. When considering this location and the uses, there may be a justification in reducing parking requirements based on walkability, income of residents, the mix of land use nearby, and the possibility that workplaces may have Commute Trip Reduction programs.

### RECOMMENDATIONS

The analysis shows a range of parking stalls requirements identified by bylaws in sample municipalities and ITE rates ranging from nine to 21 stalls for vehicles, and at least 15 bike parking spaces specifically for amenity housing residents. The Peaks of Canmore, another local development containing similar amenity-type housing, is currently providing parking at a lower rate than is proposed for this site.

The total parking available for the amenity housing units at this site includes 12 vehicles stalls, 20 bike lockers and 46 ground level exterior covered and securable bike parking stalls.

Based on reviewed rates, the provided vehicle parking stalls will be more than sufficient for 30 single occupancy rooms and can easily accommodate at least 36 beds (based on the Jasper rate) to 40 beds (based on the ITE Parking Generation rate for affordable housing). These parking stalls are combined with 66 available bicycle parking stalls on the site, which provides 20 interior locked bike parking stalls and 46 additional ground level covered and lockable exterior stalls guarantees secure easily accessible bike parking for 46 amenity housing residents, assuming each resident requires a covered, secure surface bicycle stall.

The provision of more than 12 vehicle stalls would likely be an oversupply of parking under most operations of the site, which would not align with the multi-modal goals of Canmore. In the event that the amenity housing is consistently occupied by more than 40 residents, and if those residents have a higher rate of vehicle ownership than anticipated, there may be a demand for on-street parking, which can be accommodated in close proximity within the community.

Kristen Faber, P.Eng

Transportation Planning Engineer

Attachment 1 – Bald Eagle Peak Chalet Drawing Package Feb. 14, 2022

Bald Eagle Peak Chalets	4 x 4-Plexes with ADUs	Difference	% Difference
13	16	-3	-23%
6	0	6	100%
0	8	-8	
19	24	-5	-26%
ort Score			
107	1.0	106.0	99%
78	65	12	16%
78	90	-12	-16%
27	24	3	11%
12	0	12	100%
0	8	-8	
39	32	7	18%
39	48		
	0		
0	8		
69	56	13	19%
2	0		
65	0		
0	16		
67	16	51	76%
46%	51%	-5%	-11%
		0.2	2%
8.1	7.5	0.6	7%
13	16	-3	-23%
33,933	31,568	2365	7%
\$235,562	\$198,368	\$37,194	16%
	. ,		100%
	\$13,360		16%
\$252,397	\$211,728	\$40,669	16%
\$50.000	\$0		
+30,000	Ŷ.º		
	Chalets  13 6 0 19 sort Score  107  78 78 78 78  27 12 0 39 30 0 69  2 65 0 67  46% 10 8.1 13 33,933  \$235,562 \$970 \$15,865	Chalets         with ADUs           13         16           6         0           0         8           19         24           107         1.0           78         65           78         90           27         24           12         0           0         8           39         48           30         0           0         8           69         56           2         0           65         0           0         16           67         16           46%         51%           10         9.8           8.1         7.5           13         16           33,933         31,568           \$235,562         \$198,368           \$970         \$15,865         \$13,360           \$252,397         \$211,728	Chalets         with ADUs           13         16         -3           6         0         6           0         8         -8           19         24         -5           sort Score           107         1.0         106.0           78         65         12           78         90         -12           27         24         3           12         0         12           0         8         -8           39         32         7           39         48         30         0           0         8         -8           39         48         30         0           0         8         -8         -8           39         48         30         0           0         8         -8         -8           39         48         30         0           0         8         -8         -8           30         0         0         13           46%         51%         -5%         10           46%         51%         -5%

#### Dale Hildebrand

From: Dale Hildebrand Sent: April 2, 2022 2:37 PM To: Sean M Hennessey Subject: RE: Follow-up

Hi.

When we presented this project to the Canmore Planning Commission we made a commitment that the six employee housing units would only be leased or sold to employers for use by their employees. The Condominium Corporation Bylaws will require that all employees who rent a room will be required have a contract with their employer confirming that the employee will adhere to the Condominium Corporation rules regarding noise, quite hours, pets, parking, etc. If the employee violates these rules, they could lose their job and be evicted. These types of employee agreements are common in the Bow Valley.

Our submissions to the Canmore Planning Commission are on-line at the following link, starting at time stamp 1:34: https://www.youtube.com/watch?v=Pc-3DYR7qCU

We are also concerned with the potential for the employee housing to be disruptive to the community, as we will have 13 Townhome units to sell. We have taken the steps noted above to ensure that the buyers of the townhome units will have peaceful enjoyment of their new homes.

Regarding parking, the Town required us to have a parking study done by an engineering firm with expertise in this area. Their study confirmed that 12 parking stalls for the 6 employee housing units is appropriate. Of note, across the highway at Peaks of Canmore there are eight 5 bedroom employee housing units. Currently the residents at this development are utilizing 7 parking stalls. Not all employees have a vehicle.

We are proposing Townhouse units that will be smaller than 4-plex units and will provide more affordable housing options, which will be good for Teepee Town and for Canmore.

Looking forward to discussing further.

Regards,

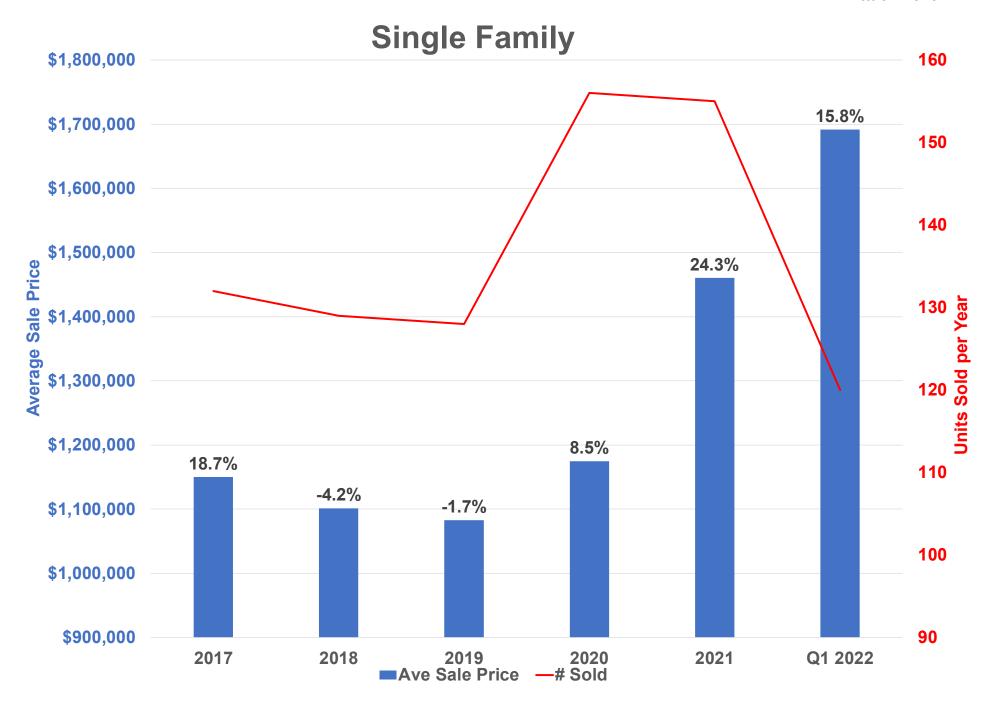
### W. Dale Hildebrand, P.Eng., M.B.A. President

Arbus Mountain Homes Inc. 17 MacDonald Place Canmore Alberta T1W 2N1 403-869-6200 dale@arbusmtnhomes.com

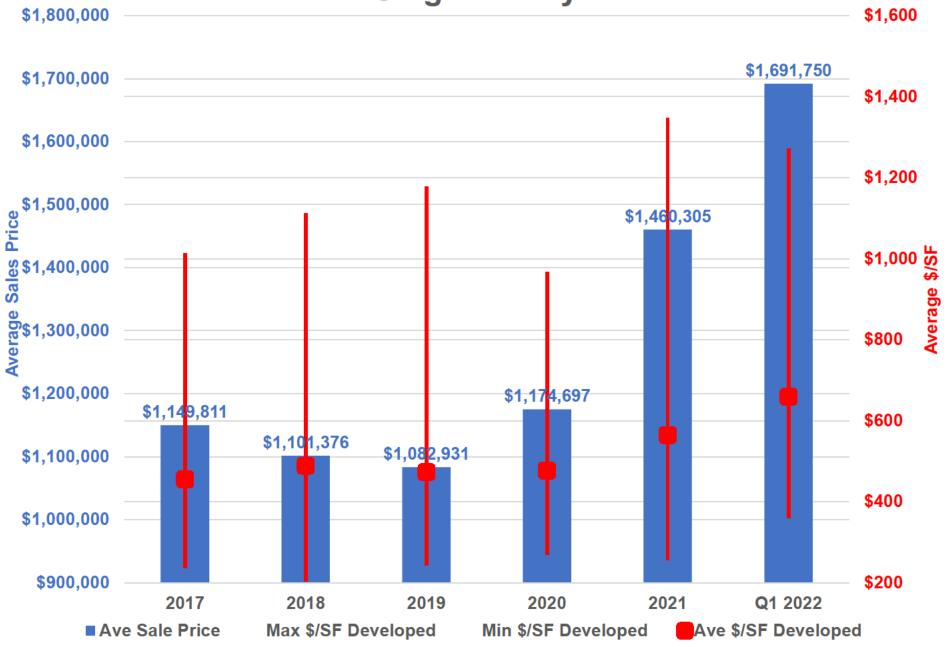
www.arbusmtnhomes.com

#### STRICTLY PERSONAL AND CONFIDENTIAL.

This email may contain confidential and proprietary material for the sole use of the intended recipient. Any review or distribution by others is strictly prohibited. If you are not the intended recipient please contact the sender and delete all copies. Thank you.



# **Single Family**



### dale.hildebrand@shaw.ca

From: Sean Krausert < sean.krausert@canmore.ca>

**Sent:** April 4, 2022 9:44 AM

**To:** Laurie Edward; Harrison Wolfe; ghada@waymarker.ca; dale.hildebrand@shaw.ca; Brian D. Talbot;

steve@ashtonconstruction.ca; Dougal Forteath; Whitney Smithers

**Cc:** Sara Jones

**Subject:** Employee Housing

Thanks again to all of you for your time on March 17<sup>th</sup> to discuss the employee housing situation in Canmore and possible solutions.

Our discussion was a sobering, if not outright depressing, reminder of the severity of income appropriate housing for the demographic that is above social housing but below Canmore Community Housing qualifications. For lack of a better term, I understand this portion of the housing spectrum as "Employee Housing".

During our discussion a number of ideas emerged with respect to increasing Canmore's inventory of income appropriate housing at various areas of the housing spectrum, some of which require additional powers being granted to the municipality by the province (e.g. inclusionary zoning) while others will be examined to determine whether they are practical in the Canmore context (e.g. greater relaxations re employee housing). Of course, we also briefly spoke about moving towards construction of a purpose built employee housing complex, which we will continue to discuss and explore in the coming months.

The most promising near future opportunity with respect to Employee Housing that we discussed was the development of a not-for-profit organization that would own and/or manage a stock of residential units rented by local businesses to house their respective employees. This not-for-profit would manage the inventory so business owners and/or owners of the residential units would not have to do so. The stock of residential units would be comprised of new purpose built units and privately owned units (e.g. legal basement suites). An excellent example of new purpose built units that would be perfect additions to this not-for-profit Employee Housing initiative would be common area amenity units such as those being proposed to be built on Bow Valley Trail by Dale Hildebrand. One topic of future discussion in this regard is how the Town might incentivize more of these types of units being built.

As we discussed, the immediate next step is for a business plan/financial model to be created for the not-for-profit Employee Housing initiative. To this end, Laurie Edward and I will be chatting in the near future about getting this work lined up at the earliest opportunity with support of the Banff Canmore Community Foundation.

I am always open to any new ideas that you may have as well as one on one conversations. It is my intent to bring this group together again as we have some progress to discuss, whether that be with respect to the not-for-profit initiative or any of the other ideas.

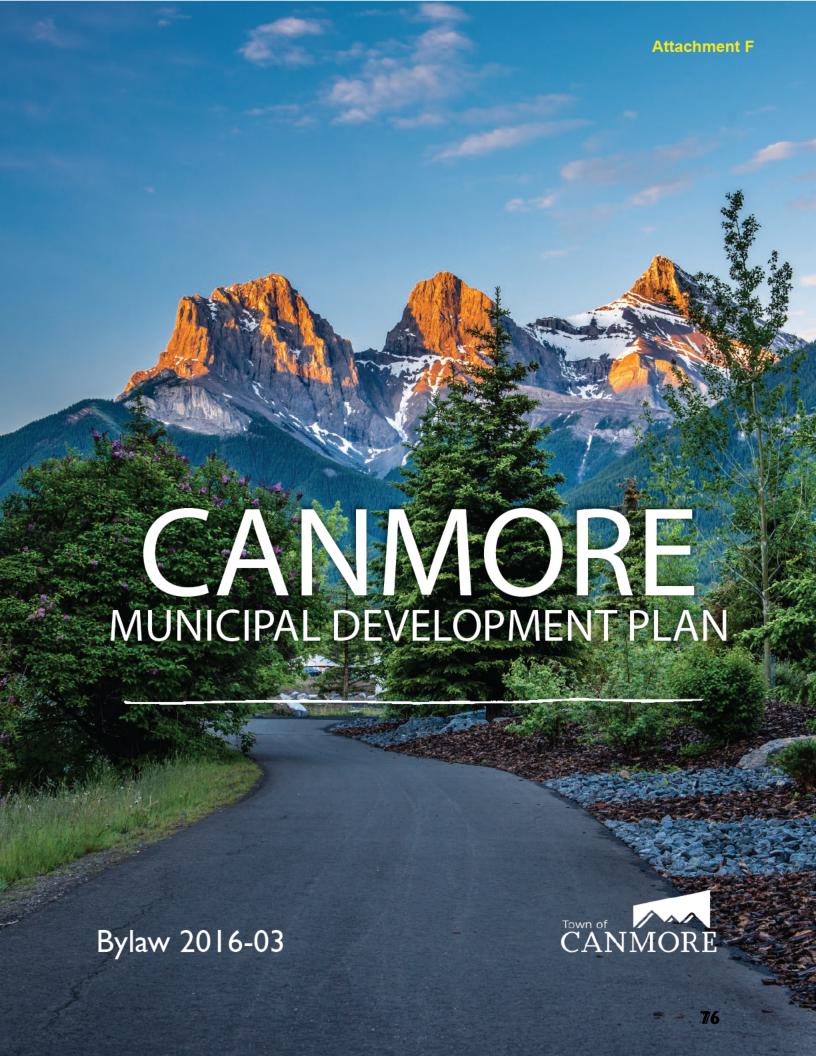
Best regards,

### **Mayor Sean Krausert**

**Town of Canmore** 

403.678.1517 office 403.609.1762 cell

www.canmore.ca





# **GOALS**

- 1 To encourage the provision of affordable housing in various types, tenures and densities to meet the demands of an inclusive community.
- 2 To provide access to a range of safe and secure affordable housing that allows for both ownership and rental opportunities.
- 3 To integrate affordable housing throughout the town.
- 4 To cooperate with local businesses and the construction and development industry in finding innovative solutions to provide affordable housing for employees.
- 5 To remove barriers and facilitate development of affordable housing according to needs and demand.

One of the most complex and challenging issues facing Canmore's desire to sustain a population of diverse residents is housing, both the availability and affordability of adequate housing. The socio- economic diversity required to sustain a healthy community will not be achieved without intervention in the housing market.

Current trends could result in a number of negative impacts including a deficiency of employees required to keep businesses open or the need for employees to travel from outside of the Bow Valley. The Town must work with residents, the business community and the development/construction industry to create housing opportunities, in order to be successful.

The Town influences the provision of non-market affordable housing for rent or for purchase to residents of Canmore through its involvement with Canmore Community Housing Corporation (CCHC) and Bow Valley Regional Housing Authority (BVRHA). The Town continues to seek for new and expanded opportunities to provide affordable housing.

### **POLICIES**

### 5.1 GENERAL AFFORDABLE HOUSING POLICIES

### **Housing Variety**

- 5.1.1 Land use policies and other initiatives that encourage a wide range of affordable housing types, tenures and densities should be supported.
- 5.1.2 Affordable housing should be integrated and distributed throughout Canmore's neighbourhoods, with preference given to locations within reasonable walking area of the Town Centre, commercial and mixed use areas, or transit stops.

### **Alternate Standards and Variances**

5.1.3 Alternate or less stringent architectural design standards for affordable housing will be allowed where the development remains complementary to the neighbourhood in which it is located.

### Public-Private Partnerships

5.1.4 Negotiations with third party construction contractors, non- profit organizations and private sector builders that result in the provision of affordable housing will be supported and encouraged.

## 5.2 NON-MARKET AFFORDABLE HOUSING

## **Target**

5.2.1 An action plan that targets 20% of residential growth as non-market affordable housing developed concurrently with market residential growth will be created and maintained.

## Non-Market Affordable Housing Incentives

- 5.2.2 Opportunities for density bonusing will be provided where non-market affordable housing units are constructed, pursuant to density bonusing regulations.
- 5.2.3 Additional variances beyond density bonusing should be considered for developments that include non-market affordable housing units, including but not limited to floor area ratio (FAR), parking, building height, architectural design and landscaping.
- 5.2.4 In addition to the density bonus regulations and additional variance powers of an approval authority, other regulations or land use districts that incentivize the provision of non-market affordable housing units shall be implemented.
- 5.2.5 Where non-market affordable housing units are constructed, Municipal Reserve (MR) dedication requirements specified in 7.2.1 may be reduced provided the Town deems the open space and/or school land dedication sufficient.

# Non-Market Accessory Suite Incentives

5.2.6 An incentive program should be developed to encourage homeowners to construct

secondary and garden suites which may include a grant program, tax incentives, application fee reductions, or variances to land use bylaw requirements.

# **Provincially Subsidized Housing**

5.2.7 The Town shall continue to cooperate with senior government and private agencies to assist in providing housing to meet the needs of seniors and physically or mentally disadvantaged residents.

### 5.3 MARKET AFFORDABLE HOUSING

### **Housing for Employees**

- 5.3.1 Conversion of spaces in the upper floors of existing buildings in industrial areas which are marginally useful for industrial purposes into housing for employees and live-work spaces may be allowed. The residential conversion should not compromise the primary industrial use of the area.
- 5.3.2 Development or conversion of upper floors of mixed-use or commercial buildings or main floor spaces that do not function well for commercial frontage into housing for employees and live-work spaces may be allowed. Variances to land use bylaw regulations, such as parking, may be approved to facilitate such development.
- 5.3.3 A strategy for housing employees should be implemented by the Town in partnership with an affordable housing agent, developers, business owners and economic development partners.
- 5.3.4 Private initiatives to create additional seasonal and permanent employee housing opportunities should be supported by the Town.
- The management and administration of housing for employees shall be the responsibility of the businesses or commercial accommodation developers that are required to build and maintain the housing. Such housing will be required to be operated in such a manner that the Town can monitor and verify that any employee housing obligations are being satisfied.

## **Market Accessory Suites and Incentives**

- 5.3.6 Provision of secondary and garden suites in new and existing neighbourhoods should be encouraged.
- 5.3.7 The Town shall encourage or incentivize homeowners to design and construct single family detached dwellings in such a manner as to allow the potential for future suite development with minimal modification and expenditures.

# Alternate Residential Designs

5.3.8 The Town shall encourage and work with developers to facilitate the construction of new housing developments that achieve affordability or utilize innovative and alternative designs, including but not limited to:

- a. Small and narrow lot subdivisions,
- b. Modular and manufactured homes,
- c. Grow homes,
- d. Next homes, and
- e. Micro and tiny homes.

\*\*\* The MDP is designed and intended to be read and used in a comprehensive manner. Sections and policies are closely connected to each other, and need to be read in context and not in isolation from each other. Section 18 Implementation and Monitoring provides details for how policies from each section are implemented through land use decisions. \*\*\*

### Attachment G

Canmore Regular Business Meeting April 5, 2022 9:00 a.m.

https://www.youtube.com/watch?v=bOlybof4gGc time stamp 1:15:45

# Reasons for Recommendation

- ▶ Helps to address the Town's critical housing needs
- Limited supply in the Bow Valley Trail area
- Losing supply in Teepee Town area with redevelopment
- Minimal impact expected
- Objections raised by the public were minimal and can be addressed
- ► Concerns for detailed design can be dealt with at the Development Permit stage

Town Administration's presentation to council regarding proposed amendments to the ARP and LUB 2021-20 and 2021-21 for proposed development at 500 Bow Valley Trail.

# Submissions received in Support of the subject appeal

- Robert Khuu, 1239A 1st Ave
- Tara Van Kessel, 1, 1401 1st Ave
- Julia Schumacher, 135 15th street

April 13, 2022

RE: Subdivision & Development Appeal Board Hearing
1330, 1338, 1342 1st Avenue Plan 1095f, Block 94
that Portion of Lot 15 which lies to the SE of the NW 25 feet
thereof and all of Lot 16 Plan 1095f, Block 94
Lot 14 and the NW 25 feet throughout of Lot 15
Plan 1095f, Block 94, Lot 13
13 Townhouse Units and 6 Common Amenity Housing Units Development
Maximum Density, Maximum Eave Line Height, Maximum Canopy Projection in Rear Yard, and Building
Stepback Variance
Appeal against an approval by the Canmore Planning Commission.

Dear Sir/Madam,

The Teepee Town ARP was amended by council after consecutive years of review beginning 2003 to 2005, then 15 years later from 2015 to 2018. The planning study and public engagement process was to stimulate redevelopment using environmental and density incentives and relax requirements.

The collective efforts of the Teepee Town task force, BOWDA, the Town of Canmore, third party consultants and planners, and the community worked together for the amendments thought necessary to enhance the pedestrian experience, transportation and street scape, by giving further license for affordable and functional design.

The planning work done by the many, in previous years was to reduce the requirements for variances and as a result, the scrutiny by the planning commission of each variance request. This was accomplished by the latest amendments to the ARP. That being said, it is appreciated that variances should not hold up the good design and as such, the community redevelopment objectives.

The multiple variances sought in this development on First Avenue seem only to create density, maybe unknowingly ignoring or undermining the collaborative hours of design considerations and intent invested by Teepee Town stakeholders over two decades.

Regards,

**Robert Khuu** 

To Whom it May Concern,

This message is regarding the concerns I have with the new approved development on 1<sup>st</sup> Avenue in TeePee Town, 1330, 1338, 1342 1<sup>st</sup> Avenue. To start, I'll mention that our community has been force into the appeal process. As the voice of the community, I sent an email to Riley Welden on Feb12/22 at 3:42PM asking for more information regarding this proposal. I did not get a response. I sent a second email on Feb 25/22, Riley responded, and a virtual meeting was set up for that afternoon. During this meeting I was informed that the town had already approved the project and that an appeal was the only way to dispute the process. It is very unfortunate for all parties that we are forced into this appeal, it is costing the community money, the builder stress, and Canmore tax dollars.

We moved to TeePee Town with a vision that great change was coming. An upcoming central neighborhood fit for raising our family. We are extremely disappointed that 30 staff housing bedrooms will be in our community. This will attract transient workers, creating noise and traffic making it unsafe for our children. 12 parking stalls for 30 bedrooms at which most will have 2 to a room seems unreasonable. This is not a good fit for our community filled with young families.

The town planners spent a great deal of time working on the zoning over the past years. I am unsure why these zonings aren't being followed and several variances are being allowed. The height variance will contribute to less light in the area. The increased density will bring more traffic and cars to this area that already has significant parking issues. This new proposal has several biking stalls, I am unsure how this has any merit living in a mountain winter town where people drive to get to work and enjoy the outdoors.

Please review this plan and consider the concerns of our community and approve a project in line with the current zoning. We don't want late night noise waking our kids, we don't want traffic and parking issues, nor do we want the increased height that will block natural light. We only ask that the current zoning is followed with no variances.

Regards,

Tara Van kessel

### **Katy Bravo-Stewart**

From: Julia Schumacher FOIP

**Sent:** April 12, 2022 11:09 AM

**To:** Shared.Planning

**Subject:** Teepee Town Project Appeal

Follow Up Flag: Follow up Flag Status: Completed

Categories: UPCOMING SDAB

CAUTION: This email originated from outside of the organization. Do not click links or open attachments unless you recognize the sender and know the content is safe.

Hello, my name is Julia. I own a home, with my small family of 3, in Tipi Town, on the street & block of the proposed development.

I'd like to see the existing maximums respected to set a neighbourhood standard. And I'd like to see the property parking stall requirements increased.

- Maximum occupancy Density needs to be respected in order to control high traffic on streets where our kids play and ride their bikes.
- Parking issues increase. Needs to be minimum 1 parking space per unit/per staff accommodation rental room = 19 parking stalls.
   Adults own cars. There is no way around that. Otherwise tipi town becomes over run w car storage on the road. Which is a safety issue for bike and kid-visibility on our Main Street.
- Without a proper setback from the property line, it takes over too much space in our already very narrow main street, narrowing it further, which also reduces the space available for parking on the property. Also possibly concern for pedestrian visibility?
- Height increase: concerns of blocking sunlight and views. Height max should be respected and maintained.

Seems to me, the developer is pushing the size and density limits for their own convenience / profit without sufficient parking considerations.

I believe the maximums and minimums in the original permits are there to control these larger development projects from overtaking and becoming bulky eyesores alongside our family homes. All original guidelines need to remain.

Personally, we experience a high need for more parking spaces within this particular block, as it is. Street parking is not a solution to this already existing issue.

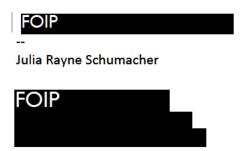
What is the highest building in tipi town? How does this one compare? Also, let's not do brown please.

Thank you for your time and consideration,

Julia



(Full-time Tipi Town resident for 7.5 years)



Appeal Hearing
PL20210423
1330, 1338, 1342 1st Avenue Plan 1095f, Block 94
that Portion of Lot 15 which lies to the SE of the NW 25 feet
thereof and all of Lot 16 Plan 1095f, Block 94
Lot 14 and the NW 25 feet throughout of Lot 15
Plan 1095f, Block 94, Lot 13
13 Townhouse Units and 6 Common Amenity Housing Units Development
Maximum Density, Maximum Eave Line Height, Maximum Canopy Projection in Rear
Yard, and Building Stepback Variance.
Appeal against an approval by the Canmore Planning Commission

- 1. New Information Co-Submission by Appellant (Sean Hennessey) and Applicant (Dale Hildebrand) for the SDAB Board to review with the following attachments:
  - o Appellant and Applicant Cover-letter
  - o Revised Schedule "A"
  - o 2013 Impact Offset Matrix by Arbus Mtn. Homes BEPC
- 2. New information of Non-Support for the Appeal Chase Mullen
- 3. New information of **Revised Letter** of Support for the Appeal Julia Schumacher
- 4. New information of Neutral for the Appeal Joey and Joanne Young



April 20, 2022

17 MacDonald Place Canmore AB Canada T1W 2N1

403-869-6200

dale@arbusmtnhomes.com

Subdivision and Development Appeal Board Canmore Civic Center 902 7 Avenue Canmore, Alberta T1W 3K1

Attn: Katy Bravo Stewart via email: sdab@canmore.ca

Re: Subdivision & Development Appeal Board Hearing 1330, 1338, 1342 1st Avenue Plan 1095f, Block 94 that Portion of Lot 15 which lies to the SE of the NW 25 feet thereof and all of Lot 16 Plan 1095f, Block 94 Lot 14 and the NW 25 feet throughout of Lot 15 Plan 1095f, Block 94, Lot 13

13 Townhouse Units and 6 Common Amenity Housing Units Development Maximum Density, Maximum Eave Line Height, Maximum Canopy Projection in Rear Yard, and Building Stepback Variance

**Appellants / Applicant Proposal** 

Representatives for the Appellants and the Applicant (Arbus Mountain Homes Inc.) have reached a settlement for a revised design for the subject properties. The Appellants and the Applicant request that the SDAB approve this proposal.

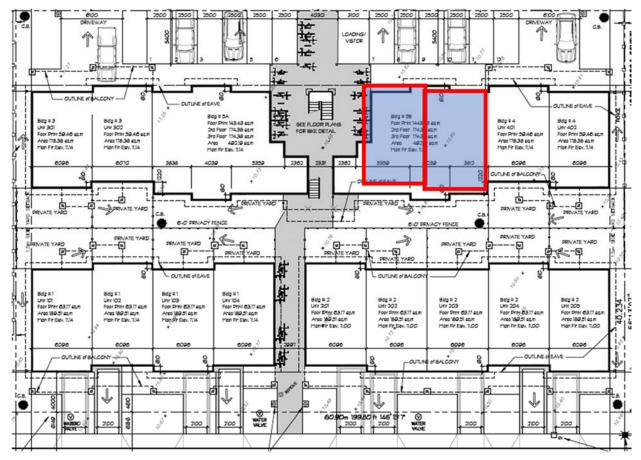
### Proposal

Replace proposed Building 5B, which would house three employee accommodation units, with two additional Townhomes units, identical to those proposed for Buildings 3 and 4. The proposed would therefore have:

- Nine Townhomes along 1st Ave
- Six Townhomes along the allev
- Three 5 bedroom Common Amenity Housing units along the alley
- Sustainability Screening Report Score of about 53
- Overall density of 73.5 units/Ha

Please see attached table that compares the approved DP project (Bald Eagle Peak Chalets with 6 Employee Units), the Appellants and the Applicant proposal (Bald Eagle Peak Chalets with 3 Employee Units) and the alternative project should the appeal be granted (4 x 4-Plexes with ADUs).

The sketch below shows the two townhome units proposed to replace Building 5B:



## **Benefits of Proposal**

The Appellants and the Applicant proposal offers the following benefits to the community:

- Reduced occupancy density, parking and traffic associated with the employee accommodation units
- Reduced unit density
- Maintains courtyard and private amenity spaces
- Will allow for employee accommodation unit common areas (kitchen & living room) to be slightly larger
- Maintains Town of Canmore policy alignment to support the LUB discretionary use and the LUB variances

At the public hearing tomorrow the Appellants and the Applicant will offer additional oral submissions on this proposal. Please contact me at 403-869-6200 or <a href="mailto:dale@arbusmtnhomes.com">dale@arbusmtnhomes.com</a> if you require any additional information.

Sincerely,

**Arbus Mountain Homes Inc.** 

W. Dale Hildebrand, P.Eng., M.B.A. President

War alder

	Bald Eagle Peak Chalets with 6 Employee Units	Bald Eagle Peak Chalets with 3 Employee Units	4 x 4-Plexes with ADUs
Units			
Residential	13	15	16
Employee Housing	6	3	0
ADU	0	0	8
•	19	18	24
Sustainability Screening Report	rt Score		
	107	53	1
Unit Density			
units per HA without ADUs	78	73	65
units per HA with ADUs	78	73	90
Vehicle Parking			
Residential (required)	14	16	17
Employee Housing	12	6	0
ADU	0	0	8
	26	22	25
Residential (incl. driveways)	27	31	24
D. L.	39	37	32
Bedrooms	20	45	40
Residential	39 30	45 15	48
Employee Housing ADU	0	0	0
ADO	69	60	56
n'' n 11			
Bike Parking	2	2	0
Residential	2	2	0
Employee Housing	65	33	0
ADU	0 67	0	16 16
	67	35	10
Site Coverage	46%	46%	51%
Max Height (m)	10	10	9.8
Max Eve Height (m)	8.1	8.1	7.5
Driveways	13	15	16
Developed SF	33,933	33,933	31,568
Town Levies			
Off site	\$235,562	\$223,164	\$198,368
Variances	\$970	\$970	
Garbage	\$15,865	\$15,030	\$13,360
	\$252,397	\$239,164	\$211,728
Town Infrastructure sidewalk landscaping fire hydrant	\$50,000	\$50,000	\$0



Town of Canmore 902 - 7th Avenue Canmore, AB, T1W 3K1 www.canmore.ca

# SCHEDULE A CONDITIONS OF APPROVAL

**DEVELOPMENT PERMIT No.:** PL20210423

LAND USE DISTRICT: TPT-CR District

APPROVED USE(S): 13-15 TOWNHOUSE UNITS

6-3 COMMON AMENITY HOUSING UNITS

1. MAXIMUM DENSITY,

MAXIMUM EAVELINE HEIGHT,

**APPROVED VARIANCE(S):** 3. MINIMIMUM BUILDING STEP BACK

4. MAXIMUM CANOPY PROJECTION

**LEGAL ADDRESS:** PLAN 1095F

BLOCK 94

THAT PORTION OF LOT 15 WHICH LIES TO THE SOUTH EAST OF THE NORTH WEST 25 FEET

THEREOF AND ALL OF LOT 16

PLAN 1095F BLOCK 94

LOT 14 AND THE NORTH WESTERLY 25 FEET

THROUGHOUT OF LOT 15

PLAN 1095F BLOCK 94 LOT 13

### **APPROVED VARIANCES TO LAND USE BYLAW 2018-22**

- 1. Section 3.18.2.12 Maximum Density: Increase maximum density from 66 units per hectare to 77.873.5 units per hectare.
- 2. Section 3.18.2.11 Maximum Eaveline Height: Increase maximum eaveline height from 7.5 m to 8.14 m.
- 3. Section 3.18.2.9 Required Building Step Back Above Eaveline: Allow no minimum step back above the eaveline for the front and rear facades of all buildings from the required minimum 1.0 m.
- 4. Section 2.4.3 Maximum Permitted Canopy Projection into the Rear Yard: Allow the canopy to project to the rear property line from the 0.6 m maximum permitted projection.

#### **STANDARD CONDITIONS:**

- 1. Prior to the release of the Development Permit, the applicant shall enter into a Development Agreement with the Town of Canmore to do the following:
  - a. construct or pay for the construction of the municipal improvements, infrastructure



Town of Canmore 902 - 7th Avenue Canmore, AB, T1W 3K1 www.canmore.ca

and services required by the development, which may include but shall not be limited to:

- Transportation;
- Water;
- Sanitary;
- Storm; and
- Fire
- b. pay the off-site levies imposed by the Off-Site Levy Bylaw; and
- c. provide security in accordance with the Engineering Design and Construction Guidelines (EDCG) to ensure the terms of the Development Agreement are carried out.
- 2. All construction associated with the approval of this Development Permit shall comply with the regulations of the Land Use Bylaw (LUB) 2018-22, unless otherwise stated under the approved variances section of this document.
- 3. All construction associated with the approval of this Development Permit shall comply with the Town of Canmore Engineering requirements as outlined in the Engineering Design and Construction Guidelines (EDCG).
- 4. All construction associated with the approval of this Development Permit shall comply with the Tree Protection Bylaw and ensure all tree protection measure are appropriately put in place prior to the development of the site, where determined necessary by the Town of Canmore Parks Department.
- 5. All construction, landscaping and exterior finishing materials are to be as shown on the approved plans and other supporting material submitted with the application.
- 6. Any trees, shrubs or other plant material installed as part of the landscaping plan which may die or are blown over, shall be replaced on an ongoing basis, prior to receipt by the developer of a Development Completion Certificate.
- 7. Any roof top mechanical apparatus, including chimneys and vents, shall be screened to the satisfaction of the Development Authority.
- 8. Access to the site for emergency vehicles shall be to the satisfaction of the Manager of Emergency Services.
- 9. All signs shall require a separate development permit.
- 10. **No occupancy** shall be permitted until an Occupancy Certificate has been issued by the Town of Canmore.

#### **SPECIFIC CONDITIONS:**

The applicant shall provide security to the Town of Canmore to ensure the completion of the project, in the form of cash or an irrevocable Letter of Credit. The amount should be equal to or no less than 1.25 (125%) of the estimated project costs for the project for landscaping and all hard surfacing, paving; and, site servicing; both to the satisfaction of the Town. The Letter of Credit shall be supplied at the time of the signing of the Development Agreement, and shall be in a format acceptable to the Town of Canmore.



Town of Canmore 902 - 7th Avenue Canmore, AB, T1W 3K1 www.canmore.ca

- 2. The Developer shall pay off site levies according to the approved bylaw adopted by Council at the time of the signing of the Development Agreement. The Development Agreement shall specify the manner of the payment of these monies and all other relevant fees and contributions as determined by approved Town of Canmore policy(ies).
- 3. The Developer shall submit and follow their approved Construction Management Plan. The construction management plan submitted shall be followed through all stages of construction. If any problems arise where the Town Bylaws are being violated, a Stop Work Order will be delivered without warning and all construction shall cease until all problems have been rectified to the satisfaction of the Town of Canmore.
- 4. The Developer is required to provide a minimum of 25-21 vehicle parking stalls (plus 1 visitor/loading stall), 20-15 long term bicycle stalls and 48-15 short term bicycle stalls as shown more or less in the approved plans to the satisfaction of the Development Officer. The Developer shall provide 1 visitor/loading stall in the location indicated in the approved plans. All on-site parking stalls, and loading spaces shall be graded and paved to dispose of drainage to the satisfaction of the Development Officer.
- 5. The Developer shall provide landscaping generally in accordance with the approved landscaping plan.
- 6. The Developer agrees to comply with the requirements for enhanced green construction, and that the development will be 1-10% better than the current NECB in place at the time of development as outlined in Section 11 Green Building Regulations of the Land Use Bylaw.
- 7. Commitments expressed in the Developer's Sustainability Screening Report become conditions of approval upon the signing of this Schedule A and will be included in the development agreement.
- 8. No plant material is permitted between 0.0m and 1.5m from the building.
- 9. Unless permission is granted by the Town of Canmore, snow clearing shall be handled on-site. No snow shall be pushed onto public land.
- 10. The Developer shall screen any mechanical equipment or vents to the satisfaction of the Development Officer.
- 11. The Developer has requested the use of the Town of Canmore's solid waste services for this development. The Developer acknowledges and agrees to pay a levy and then a monthly fee, as established by and to satisfaction of the Town of Canmore, for use of this service.

### **Prior to the Release of the Development Permit Conditions**

12. **Prior to the release of the Development Permit**, the Developer shall submit updated plans showing the relocation of street light within 1<sup>st</sup> Avenue and the power poles and associated pole anchors in the rear lane, as shown below, to a location that ensures the infrastructure does not conflict with minimum vehicle parking stall/driveway offsets and dimensions in accordance with the Town of Canmore Engineering Design and Community Guidelines and other applicable utility provider offsets.

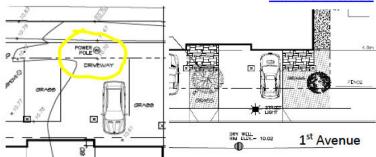
Rear Lane Rear Lane

Town of

# Planning & Development Department Town of Canmore

Town of Canmore 902 - 7th Avenue Canmore, AB, T1 W 3K1 www.canmore.ca





- 13. Prior to the release of the Development Permit, the Developer shall submit updated drawings showing the location and dimensions of the required 48-15 exterior, sheltered and lit bicycle parking stalls and the 20-30 required bike lockers, in accordance with the Town of Canmore Engineering Design and Construction Guidelines and to the satisfaction of the Engineering Department.
- 14. Prior to the release of the Development Permit, the Developer shall pay the following variance fees:

Four (4) approved variances:

Discretion limited in Land Use Bylaw 1@ \$370.00 = \$370.00 Discretion not limited in Land Use Bylaw 3@ \$200.00 = \$600.00

TOTAL FEES PAYABLE: \$970.00

- 15. Prior to the release of the Development Permit the Developer shall pay \$835 per unit, collected through the Development Agreement, as a levy for use of the Town of Canmore's solid waste services.
- 16. Prior to the release of the Development Permit the Developer shall submit revised drawings showing additional architectural elements to frame the townhouse entrances/doorways. The architectural elements will be to the satisfaction of the Development Officer.

### Prior to the Release of the Building Permit and Commencement of Construction Conditions

- 17. Prior to the release of the building permit, the Developer shall consolidate Lot 13, Block 94, Plan 1095F; and Lot 14 and the north westerly 25 feet throughout of Lot 15, Block 94, Plan 1095F; and that portion of Lot 15 which lies to the south east of the north west 25 feet thereof and all of Lot 16, Block 94, Plan 1095F to the satisfaction of the Development Officer.
- 18. Future changes are being planned for the roadway network in Teepee Town, consistent with the Town's Integrated Transportation Plan. Features of the new design will include traffic calming and improved conditions for walking and cycling. This work will involve reconstruction of the road right-of-way and changes to elevations on 1<sup>st</sup> Avenue and the lanes surrounding the site, which will inform grading on the site and tie-ins to private property. Prior to the release of the building permit, the Developer shall:
  - Ensure the site frontage is tied back to the existing cross-section at either end of the frontage to function in the interim until the remainder of the roadway is built to the new standard; and
  - b. Undertake detailed design and construction of a 1.8m sidewalk, curb and gutter, boulevard, and streetlighting to fit in with the future streetscape and tie this development into the neighbourhood along the 1<sup>st</sup> Avenue frontage of the site.



Town of Canmore 902 - 7th Avenue Canmore, AB, T1W 3K1 www.canmore.ca

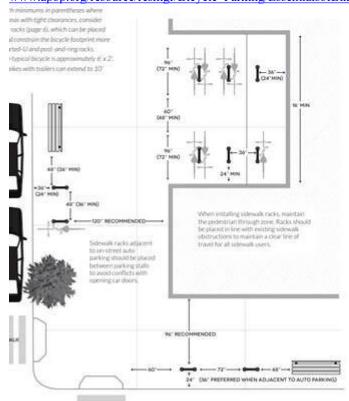
Driveway interface with the roadway must be a rolled curb.

Detailed design including ground floor elevation shall be to the Satisfaction of the Town of Canmore Engineering Department.

- 19. **Prior to the release of the building permit,** the Developer shall submit a revised site plan showing the location/designated areas for snow storage onsite to the satisfaction of the Development Officer and Town of Canmore Engineering Department.
- 20. **Prior to the release of the building permit**, the Developer shall submit revised drawings showing all private utilities and/or infrastructure is located within the site and not the road right-of-way and is a minimum 0.5m away from any sidewalk or driveway. These drawings shall be to the satisfaction of the Town of Canmore Engineering Department.
- 21. The applicant must provide a detail for interior and exterior bicycle parking stalls, indicating dimensions and spacing, prior to the release of a Building Permit and subject to approval by the Engineering Department.

All bicycle parking facilities shall be installed in accordance with the "recommended" (not minimum) dimensions presented in the Association of Pedestrian and Bicycle Professionals Essentials of Bike Parking guidelines. Inverted U racks are recommended, 'rim bender' style bicycle racks are not permitted.

www.apbp.org/resource/resmgr/Bicycle Parking/EssentialsofBikeParking FINA.pdf





Town of Canmore 902 - 7th Avenue Canmore, AB, T1W 3K1 www.canmore.ca

- 22. **Prior to the release of the building permit**, the Developer shall submit detailed drywell design drawings to the satisfaction of Town of Canmore Engineering Department.
- 23. **Prior to the release of the building permit**, the Developer shall submit detailed grading and servicing drawings to the satisfaction of Town of Canmore Engineering Department.
- 24. **Prior to the release of the Building Permit**, an updated servicing design narrative will be provided showing the calculated design flows for both water and sanitary sewer. The design narrative to state that designs are to be in accordance with the Town of Canmore, Engineering Design and Construction Guidelines to the satisfaction of the Town of Canmore Engineering Department.
- 25. **Prior to the release of the Building Permit,** the Developer shall submit a Stormwater Management Design narrative. The design narrative to state that designs are to be in accordance with the Town of Canmore, Engineering Design and Construction Guidelines to the satisfaction of the Town of Canmore Engineering Department.
- 26. **Prior to the release of the Building Permit**, the Developer shall submit addressing in accordance with the Town's Civic Addressing Protocol.
- 27. **Prior to the release of the Building Permit,** the Developer shall provide lighting details as required by, and in conformance with Land Use Bylaw 2018-22 and to the satisfaction of the Development Officer.
- 28. **Prior to the release of the Building Permit**, the Developer shall provide a pre-construction energy report estimating the energy efficiency of the development using the current NECB.

### **Prior to Occupancy and Operation Conditions**

29.	Prior to occupancy, the Developer shall provide evidence that the building achieved between
	1-10% better than the current NECB in place at the time of development as outlined in Section
	11 Green Building Regulations of the Land Use Bylaw.

Signature		Date	
IS A NOTICE POSTING REQUIRED:	X VESNO		

# **BEPC Sizes**

Unit	Number	lower	main	upper	total
30 ft	4	385	600	600	6,340
34 ft	9	460	680	680	16,380
Amenity	6		1,602		9,613
					32,333

Application Details Approved Jan. 22, 2013

# **Sustainability Screening Report Process Impact - Offset Matrix**

Project / Application Details from Applicant	Input information
	in shaded cells
For Residential Only Projects	
Proposed Residential Units	19
Gross Floor Area (sq. m.) of Residential Development	3003.857069
Net Residential Density per ha. (excluding MR, ER and roads)	77.55102041
For Commercial Only Projects	
Gross Floor Area (sq. m.) of Commercial Development	0
For Industrial Only Projects	
Gross Floor Area (sq. m.) of Industrial Development	0
For Mixed Use Only Projects	
Proposed Residential Units	0
Gross Floor Area (sq. m.) of Residential Development	0
Gross Floor Area (sq. m.) of Commercial Development	0
Total Gross Floor Area (sq.m.) of Commercial Development	T 0
Floor Area Ratio of Commercial Development	0.00
Site Area (sq. m.)	0
Site Area Previously Undeveloped (sq. m.)	0
Total Gross Floor Area (sq.m.) of all development	3003.857069
Average Sales Price Proposed for Residential Units	\$857,000
Estimated Assessment Value: commercial	\$0
Estimated Assessment Value: residential	\$16,283,000
New public road length (m)	0
Length of designated public trail (m)	0
Number of jobs created over median income (\$33,500)	0
Number of jobs created below median income (\$33,500)	0

1 FTE = 40 hours / week or 0.5FTE = 20 hours / week

# Project / Application Details to be calculated by Town

Distance from Downtown along road network (metres)	2.1
Distance from Waste Water Treatment Plant along sewer gravity (metres)	3
Distance from Waste Water Treatment Plant along sewer pressure (metres)	0
Amount of land within or adjacent to Environmental Sensitive Areas	0

# **Sustainability Screening Report Process**

# IMPACT MATRIX

Impacts of Development	Description of Measure	Calculated Impact	Relative Footprint	% to whole number conversion	Importance Rating	Score
Economic Sustainability						
	% of jobs proposed with					
	higher than median income					
ncome and Wages	for individuals	0.00000	0.000		3.0	0.00
	Change to ratio of non-					
Non-Residential Tax Assessment	residential assessment	0.18659	-0.355		2.0	-0.71
Environmental Stewardship						
Residential Water Consumption		5784.360	-0.68%	-0.685	1.0	-0.68
Commercial Water Consumption		0.000	0.00%	0.000	1.0	0.00
Residential Solid Waste Generation		7.6228	-0.25%	-0.245	2.0	-0.49
Commercial Solid Waste Generation		0.000	0.00%	0.000	2.0	0.00
All Building Energy use and GHG emissions		592	-0.37%	-0.366	5.0	-1.83
ransportation	Distance from Downtown	2454.9	0.999		2.0	0.00
nfrastructure (sanitary-gravity)	Distance from WWTP	1361	0.998		1.0	0.00
nfrastructure (sanitary-pressure)	Distance from WWTP	2098	1.000		2.0	0.00
Environmentally Sensitive Lands	Amount of land within or adjacent to an ESA	0.00000	0.000%	0.000	4.0	0.00
	How much land is being					
and Consumption	developed?	0.00000	0.000%	0.000	1.0	0.00
Efficient Residential Land Use	Density	2.00	199.63%	2.00	1.0	0.00
Efficient Commercial Land Use	Density	0.00	-1.00	-1.00	1.0	0.00
Efficient Industrial Land Use	Density	0.00	-1.00	-1.00	1.0	0.00
Efficient Mixed Use Residential Land Use	Density (d.u. / hect.)	0.00	0.00%	0.000	1.0	0.00
Efficient Mixed Use Commercial Land Use	Density (FAR)	0.00	0.00%	0.00	1.0	0.00
Antonio of Annillo Victoria	Total distance (metres) of maintained trails / per	215.52	-0.36%	-0.36	1.5	-0.55
Metres of trails / capita  Metres of new roads to service development	Total distance of new roads/current length of streets, roads and laneways	210.02	0.000%	0.000	4.0	0.00
vicines of new roads to service development	jaticets, roads and laneways		0.00070	0.000	4.0	0.00
Social Fabric						
Affordability of Market housing (in relation to median ncome)	Average Housing Cost in relation to Area Median Income	22.91	-0.815		5.0	-4.08
DAH Hausing	Number of units required to maintain current PAH ratio	0.339	0.220%	-0.229	5.0	1 1/
PAH Housing	Number of units required to	บ.ออฮ	-0.229%	-0.229	5.0	-1.14
Seniors Housing	maintain current SH ratio	0.197	-0.229%	-0.229	4.0	-0.92
John Colling	Number of units required to	5.157	-0.22370	-0.220	7.0	-0.02
Employee Housing	maintain current EH ratio  Number of approved and	0.847	-0.229%	-0.229	3.0	-0.69
Childcare spaces	licensed spaces / per capita		-0.364%	-0.364	2.5	-0.91
Library	Materials per capita	2	-0.364%	-0.364	1.0	-0.36
Food Bank Usage	People Served	3	-0.364%	-0.364	2.0	-0.73
Journal Control	Number of people receiving	-	-0.004 /0	-0.504	2.0	-0.13
Social Assistance Payments	social assistance Offenses against persons		-0.477%	-0.477	1.5	-0.72

TOTAL -14.17

# **Sustainability Screening Report Process**

OFFSETS CHECKLIST	Proposed Offset			Importance Rating	Score
Building Economic Sustainability					
"Economic sustainability requires a diversity of income sources and the participation of a diverse, local, workforce."					
What is the long-term fiscal impact to the Town?					
OBJECTIVE: To ensure the long term financial sustainability of the Town.					
Was the InfraCycle assessment tool used? What was the result of the assessment / fiscal impact study?		None or Neutral	Scale of Development Multiplier		
Enter "1" in appropriate box		Weakly Positive	1.6	0.5	0
		Moderately Positive Strongly Positive	1.6 1.6	1 1.5	0
		Ottorigly Fositive	1.0	1.3	
Does the project move the Town towards increasing the amount of commercial assessment?	0.0540	T	<u> </u>	4	0.00
What is the change to the ratio of non-residential to residential assessment?	-0.3549			1	0.00
Does the project create above median paying employment?					
What is the change to the ratio of jobs above median income?	0.0000		0	3	0.00
Does the project contribute to economic diversification?					
OBJECTIVE: To diversify employment opportunities outside of the existing principle sectors: Accommodation & Food, Construction, Personal Services, and Retail and Wholesale					
How much of the new employment is outside of the 4 most significant current sectors?		None	Scale of Development Multiplier		
Enter "1" in appropriate box		< 25% 25% - 50%	1.6 1.6	0.5	0
What is the sectoral breakdown of employment in the proposed project?  How much of the projects floor space is proposed for uses outside of the three main existing		2570 - 5070	1.0	ı	0
business sectors?		> 50%	1.6	1.5	0
How does the project contribute to the priorities contained in the Economic Development and Tourism Strategy?					
OBJECTIVE: To support the objectives of the Economic Development & Tourism Strategy.			1		
How much of the project floor space is for uses outlined as Strategic Priorities?		None	Scale of Development Multiplier		
Enter "1" in appropriate box  Tourism & Events		< 25%	1.6	0.5	0
Small & Home Based Businesses		25% - 50% > 50%	1.6 1.6	1 1.5	0
Knowledge Based Businesses Health & Wellness		1			·
What percentage of the construction labour value will be sourced to Canmore businesses?  Enter percent	90%	1			
(33% of assessed value) Construction Labour Value		1 point per \$1,000,000	<u> </u>		
Resulting Local Effect		\$ 48,844	0.048844115	0.75	0.04

What additional economic leadership or innovation is demonstrated by the project? OBJECTIVE: To lead through innovation.

What other process or program innovations does this project propose?

Describe and rate the other innovations:

Scoring Contingent on Value of		
Innovation	1.6	0

# **Enhancing Environmental Stewardship**

"Environmental Stewardship means that we must work towards our future without squandering either our cultural or our natural capital."

Does the project efficiently use developable land and resources?

OBJECTIVE: To effectively use land while minimizing the use of ecological and energy resources.

Does the project propose a residential / commercial mix of uses on site?

Enter "1" in appropriate box

compared to current levels?

		Scale of Development		
	No mix of uses	Multiplier		
(	Some mix of uses	1.6	0.25	0
	Commercial development: Is			
	at least 25% of the GFA			
	residential?	1.6	0.5	0
	Residential development: Is			
	at least 25% of the GFA			
	commercial?	1.6	0.5	0

1.6

Does the project move the Town towards m	ore efficient land use by increasing density
compared to existing densities?	

Does the development increase the **residential** density compared to current levels? 2.00 2.00 Does the development increase the commercial density compared to current levels? 0.00 0.00 0.00 0.00 Does the development increase the industrial density compared to current levels? Does the residential portion of the mixed use development increase the residential density 0.00 compared to current levels? 0.00 Does the commercial portion of the mixed use development increase the commercial density 0.00 0.00

### FOR RESIDENTIAL AND MIXED USE PROJECTS WITH A RESIDENTIAL COMPONENT ONLY:

Does the project provide reasonable access to basic community services from residences?

		Cools of Davidonment		
Futor IIII in annuanciata hav		Scale of Development		
Enter "1" in appropriate box		Multiplier		1
	4-6 within 400 metres or 7-			
y services are in close proximity?	10 within 800 metres	1.6	0.5	0
ntre / Laundry or dry cleaner /	7-10 within 400 metres or 11-			
worship /	13 within 800 metres	1.6	1	0
	11 or more within 400			
rving retail / Other building with	metres or 14 or more within			
	800 metres	1.6	1.5	0

How many

Bank / Community or civic centre / Convenience store / Daycare centre Library / Medical or dental office / Pharmacy / Post office / Place of wo

Restaurant/ Cafe / School / Supermarket / Other neighbourhood-serving office space

### FOR NON-RESIDENTIAL PROJECTS ONLY:

Does the project provide reasonable access to basic community services from the site?

Enter "1" if all the following criteria are satisfied:

Is located on a previously developed site

Is within 800 metres (½ mile) of a residential area or neighbourhood with an average density of 25 units per hectare (10 units per acre)

Is within 800 metres (½ mile) of at least 10 basic services (below)

Bank / Community or civic centre / Convenience store / Daycare centre / Laundry or dry cleaner /

Library / Medical or dental office / Pharmacy / Post office / Place of worship /

Bestaurant/ Cafe / School / Supermarket / Other neighbourhood-serving retail / Other huilding

Restaurant/ Cafe / School / Supermarket / Other neighbourhood-serving retail / Other building with office space

_					
			Caala af Davidan mant		
What water saving measures does the project propose (demonstrable improvement over average)?		None	Scale of Development Multiplier		
Trial water saving measures does the project propose (demonstrable improvement over average)?		Reduction in water use 20%	Multipliel		
Commercial Applications		from baseline	1.6	0.5	0
Enter "1" in appropriate box		or	1.0	0.5	
Enter 1 in appropriate box		Use of High Efficiency			
Posidential Applications	1	Fixtures (LEED)	1.6	0.25	0.4
Residential Applications			1.0	0.25	0.4
Desidential Applications		Use of Very High Efficiency	4.6	0.5	0
Residential Applications		Fixtures (LEED)	1.6	0.5	0
Г					
			Scale of Development		
Does the project utilize a rain water harvesting system or use 100% infiltration for storm water?		None	Multiplier		
Joes the project utilize a failt water harvesting system of use 100 /0 inilitiation for storill water?		100% storm water (10 year	Ividitibilei	1	
		` · ·			
		event and above) infiltration			
		on site (3 units and above			
		only and where a pipe			
Enter "1" in one box only		system exists)	1.6	0.25	0
		Pervious treatments (10% of			
		manufactured surfaces)	1.6	0.5	0
To the state of th		Storm water re-use - 50% or			
Water used in "re-use systems" must be used in place of potable water.		more of roof area	1.6	0.5	0
For 100% infiltration, there can be no connections to a piped storm water system (except for major		Storm water re-use - 75% or	-		
events).		more of roof area	1.6	1	0
			Scale of Development		
What construction waste diversion rate is achieved?		Less than 50%	Multiplier		
Enter "1" in appropriate box	1	> 50%	1.6	0.25	0.4
		> 75%	1.6	0.75	0
_					
			Cools of Dovelopment		
What long term, enerating wests diversion flows does the project prepare?		No diversion	Scale of Development		
What long-term, operating waste diversion flows does the project propose?		No diversion	Multiplier	1	
u.u.		Diversion of waste flow (1-3		0.5	2.2
Enter "1" in appropriate box	1	streams)	1.6	0.5	0.8
		Diversion of waste flow (>3	, <u></u>	,	_
Does the project propose on site recycling or waste processing?		streams)	1.6	1	0
Does the project encourage people to use bicycles or walking as a means of transportation?					
OBJECTIVE: To encourage the use of alternate means of transportation in the community.					
Does the project propose new public trail?					
	0.00000	<u> </u>		1.5	0.00
Does the project propose new public trail?	0.00000			1.5	0.00
Does the project propose new public trail?	0.00000			1.5	0.00
Does the project propose new public trail?	0.00000		Scale of Development	1.5	0.00

		25-50%	1.6	0.1	0
		> 50%	1.6	0.25	0
		100%	1.6	0.33	0
				0.00	<u> </u>
Does the project facilitate the use of bicycles for transportation? Bike parking proposed must be of					
adequate quality and be appropriately located. (For residential applications, this offset only applies to			Scale of Development		
developments without garages)		None	Multiplier		
developmente maieut garagee)		1 bike stall or more per	Manaphor		
Enter "1" in the appropriate box	1	residential unit	1.6	0.25	0.4
Enter 1 in the appropriate box	'	1 bike stall or more per 5	1.0	0.20	U. <del>T</del>
Commercial applications only.		required vehicle stalls	1.6	0.25	0
Commercial applications only.		required verticle statis	1.0	0.20	U
		1 covered bike stall or more			
Commercial applications only.		per 5 required vehicle stalls	1.6	0.5	0
Continercial applications only.		Covered bike parking (as	1.0	0.5	U
		above) <b>and</b> shower facilities			
Commercial applications only.		1 · · · · · · · · · · · · · · · · · · ·	1.6	0.75	0
Commercial applications only.		for employees	1.0	0.75	0
Does the project minimize the use of energy and resources both in building construction and					
· · ·					
operation?					
OR IFOTIVE: To minimize the use of recovered in the construction and encustion of haildings					
OBJECTIVE: To minimize the use of resources in the construction and operation of buildings.		1			
			0 1 (D )		
	450 0077405	l	Scale of Development		
What is the average size of the dwelling or accommodation units? (Square metres)	158.0977405	Not Applicable	Multiplier	, ,	
Enter "1" in appropriate box		<100	1.6	1	0
Calculate using residential GFA divided by the number of units.	,	100-150	1.6	0.75	0
	1	151-200	1.6	0.5	0.8
		201-250	1.6	0.1	0
		251 and above	1.6	0	0
		<u> </u>	1		
What level of green building initiatives does the project include?		LEED			
			Scale of Development		
Is the development LEED or Built Green Certified?		None	Multiplier		
		Shadow	1.6	1	0
Enter "1" in appropriate box		Certified	1.6	2	0
		Silver	1.6	3	0
		Gold	1.6	4	0
		Platinum	1.6	5	0
			_		
		Built Green			
			Scale of Development		
Enter "1" in appropriate box		None	Multiplier		
		Bronze	1.6	0.5	0
		Silver	1.6	1.5	2.4
	1		1.0		
	1	Gold	1.6	3	0
	1			3 4	0
	1	Gold	1.6		
	1	Gold	1.6		
	1	Gold	1.6		
Does the project propose to use any of the following green building certification programs?	1	Gold Platinum	1.6 1.6		
Does the project propose to use any of the following green building certification programs?  Green Globes?	1	Gold Platinum  Built Green Certification	1.6 1.6 Scale of Development Multiplier	4	0
		Gold Platinum  Built Green Certification	1.6 1.6 Scale of Development Multiplier 1.6	0	0
Green Globes?		Gold Platinum  Built Green Certification	1.6 1.6 Scale of Development Multiplier	4	0

-			,		
			Scale of Development		
What level of energy consumption reduction does a commercial building achieve?		Less than 15% improvement	i i		
Enter "1" in appropriate box		>25% improvement	1.6	0.25	0
(compared to MNECB)		>33% improvement	1.6	0.75	0
(compared to wink CB)		>42% improvement	1.6	1.1	0
		>50% improvement	1.6	1.5	0
L		250 % improvement	1.0	1.5	
What level of energy consumption reduction does a residential building achieve?		EnerGuide of <80	Scale of Development Multiplier		
		EnerGuide score of 80 or			
Enter "1" in appropriate box		more	1.6	1	0
		EnerGuide score of 82 or			-
		more	1.6	1.5	0
		EnerGuide score of 84 or			
	1	more	1.6	2	3.2
• • • • • • • • • • • • • • • • • • •					
Does the project minimize its impact on the natural environment?					
OBJECTIVE: To maintain the ecological integrity of the Bow Valley.					
If there are environmentally sensitive lands within or adjacent to the site, what mitigations or			Scale of Development		
protection are proposed?		No mitigations	Multiplier		
Enter "1" in appropriate box	1	Not located in ESA	1.6	0.5	0.8
Are mitigations possible / achievable?		Average mitigations	1.6	0.25	0
Limited building envelope?		Good mitigations	1.6	0.5	0
Dedication of lands in excess of minimal municipal reserve requirements?		High quality mitigations	1.6	1	0
Conservation offsets?					
Habitat improvements?					
Dedication of new conservation easements?					
Dedication of conservation easements on residual lands?					
Does the project minimize its impact on any adjacent Wildlife Corridors or Habitat Patch?					
OBJECTIVE: To maintain the ecological integrity of the Bow Valley.					
Does the project decrease or minimize <u>residential density</u> adjacent to environmentally sensitive lands					
adjacent or proximate to the site?		Cools of Dovelopment	٦		
Enter IIII in communicts have		Scale of Development			
Enter "1" in appropriate box		Multiplier	4		
Average lot area less than 630 m <sup>2</sup> . (no mitigation)	1	4.0	0.0000	0.5	0.00
Average lot area greater than 630 m <sup>2</sup> .		1.6	0.0000	0.5	0.00
Average lot area greater than 4,000 m <sup>2</sup> .		1.6	0.0000	1	0.00
Average lot area greater than 8,000 m <sup>2</sup> .		1.6	0.0000	1.5	0.00
Average lot area greater than 16,000 m <sup>2</sup> .		1.6	0.0000	2	0.00
r					
			Cools of David-		
Doos the project rouge on evicting content and becomfield site?		No remodiation provided	Scale of Development		
Does the project reuse an existing contaminated brownfield site?		No remediation proposed?	Multiplier	1	
Enter "4" in appropriate have		In-situ management of contaminants?	1.6	0.25	0
Enter "1" in appropriate box		Removal and disposal of	1.0	0.20	U
Geophysical and geotechnical issues not included.		contaminants?	1.6	1	0
Geophysical and geolechnical issues not included.		Contaminants!	1.0	I	U

What additional environmental leadership or innovation is demonstrated by the project?

OBJECTIVE: To lead through innovation.

99

What other process or program innovations does this project propose?

5	Scoring Contingent on Value of		
I	nnovation	1.6	0

1.6

Describe and rate the other innovations:

Describe and rate the other	innovations:					
S	trengthening the Social Fabric					
" embracing diversity and	managing our community in ways that support diversity are the means to reating and maintaining a strong social fabric"					
	<u> </u>					
What access to basic leve	Is of appropriate shelter does the project propose?					
OBJECTIVE: Increasing th	ne supply of truly affordable housing (PAH).			-		-
How many units of perpetua	lly affordable housing are in the project?		Number of units required to maintain current PAH ratio	0.000%	5	0.000
	•		0.34			
	ſ			1		<u> </u>
Does the project proposed a units?	a cash contribution towards PAH in lieu of providing affordable housing		Number of units required to maintain current PAH ratio	0.000%	4	0.000
	Unit equivalency by cash contribution (where \$275,000 equals 1 unit)		0.34			
	ī		Number of bedrooms	-		_
			required to maintain current			
How many bedrooms of emp	ployee housing are in the project?	15	EH ratio	1771.622%	3	53.149
			0.847		1	
				Scale of Development		
Are 100% of the employee h	nousing bedrooms being occupied by employees earning less than the			Multiplier		
community median income?			Enter '1' if Yes	1.6	1	0
			Number of bedrooms			
	cash contribution towards employee housing in lieu of providing		required to maintain current			
employee housing bedroom	s? nit equivalency by cash contribution (where \$115,000 equals 1 bedroom)		EH ratio 0.847	0.000%	4	0.000
O	The equivalency by cash contribution (where \$115,000 equals 1 bedroom)		0.047	1		
	,					
			Number of units required to			
How many units of seniors h	ousing (SH) are in the project?		maintain current SH ratio	0.000%	4	0.000
	•		0.197			
What availability of Emplo	yee Housing does the project propose?				_	
OBJECTIVE: Increasing the have enough staff to meet	e supply of employee housing units to ensure that businesses		None	Scale of Development Multiplier		
	bloyees will be provided housing?		1 to <25%	1.6	1	0
, 5: -: -: -	Enter "1" in appropriate box	1	25% to <50	1.6	2	3.2
			50% to <75%	1.6	3	0

75% to 100%

	-		-		
What percentage of the employees will be provided rental assistance resulting in rents 10% below			Scale of Development		
market levels?		None	Multiplier		
Enter "1" in appropriate box		<25%	1.6	0.5	0
		25% to <50	1.6	1	0
		50% to <75%	1.6	1.5	0
		75% to 100%	1.6	2	0
	1				
Does the project create growth that retains/enhances the Town's identity?			1		
			Cools of Dovelsons and		
OBJECTIVE: Canmore retains its small town character of being an open, friendly, and easily		lone	Scale of Development		
accessible place that is a visually pleasing community.  What percentage of the site ares is set aside and is effective for accommodating meeting and social		None	Multiplier		
interaction?		< 5%	1.6	0.25	0
Enter "1" in appropriate box		5% to < 10%	1.6	0.5	0
Enter 1 in appropriate box		10% to < 15%	1.6	0.75	0
		15% and above	1.6	1	0
		.070 4.114 4.5010	1.0	1	Ŭ
		Not Applicable	]		
Does the proposal retain or reuse an existing historic property or building?		No			
		Building envelope adjusted			
		o respect adjacent historic			
Has the project been designed with adjacent heritage buildings in mind?		puilding		0.25	0
		Reuse / adaptation with			
		partial retention of exterior			
		nistoric details		0.5	0
		Reuse / adaptation with full			
		etention of exterior historic			
		details		0.75	0
		Restoration of historic			
		structure		1	0
			1		
			Carla of Davidania and		
			Scale of Development		
Does the project exceed minimum municipal recense requirements (including each in liqu)? (what		evel	Multiplier		
Does the project exceed minimum municipal reserve requirements (including cash in lieu)? (what percent is above or below requirements)		< 5%	1.6	0.25	0
Enter "1" in appropriate box		5% to < 10%	1.6	0.23	0
Litter i ili appropriate box		10% to < 15%	1.6	0.75	0
		15% and above	1.6	1	0
		1070 4114 45010	1.0	ı	Ŭ
Does the project support the social fabric through cultural assistance?	]				
. ,					
			Scale of Development		
OBJECTIVE: To support and assist existing community groups and programs.		No facilities	Multiplier		
Does the project provide accessible (physically and cost) recreation or cultural facilities or programs?		Restricted public access	1.6		0
Enter "1" in appropriate box		Good public access	1.6		0
		Superior public access	1.6		0
				Scoring Contingent on	
				Value of Proposal	
			011.		
December was local and a second should be for each of the William Co.		dana an Mister d	Scale of Development		
Does the project make a contribution to recreation facilities?			Multiplier	1	
Protect HAII to garage and a few to		Equivalent to Voluntary	4.0	0.05	_
Enter "1" in appropriate box		Policy (per unit)	1.6	0.25	0

How big is the contribution relative to the proposed project budget? (1% of total construction		T	<u> </u>	
budget?)	Exceeds Voluntary Policy	1.6	0.5	0
		1	1	
		Cools of Dovolones ant		
Does the project support school enrollment? Provide evidence of support, please.	None or Minimal	Scale of Development Multiplier		
Does the project support school enfolithent? Frovide evidence of support, please.	Sustains current school	Multipliel		
Enter "1" in appropriate box	enrollment	1.6		0
	Increases school enrollment	1.6		0
			Scoring Contingent on Value of Proposal	
		1	value of Froposal	
		Scale of Development		
What level of support for current childcare facilities does the project propose?	None or Minimal	Multiplier		
	Sustains the current spaces	4.0		2
Enter "1" in appropriate box	available Increases the number of	1.6		0
	spaces available	1.6		0
	opassa at all mans		Scoring Contingent on	·
		1	Value of Proposal	
What lavel of cupport for cultural actablishments (library museum, shursh) does the project		Scale of Davidanment		
What level of support for cultural establishments (library, museum, church) does the project propose?	None or Minimal	Scale of Development Multiplier		
Enter "1" in appropriate box	Medium	1.6		0
How many people are served by the receiving organization?	High	1.6		0
			Scoring Contingent on	
How big is the contribution relative to the proposed project budget?  Significance of contribution to the recipient organization budget?			Value of Proposal	
Significance of contribution to the recipient broject?				
Significance of contribution to the recipient organization?				
			•	
		0		
What level of support for other non-profit community organizations does the project propose?	None or Minimal	Scale of Development Multiplier		
Enter "1" in appropriate box	Medium	1.6		0
How many people are served by the receiving organization?	High	1.6		0
			Scoring Contingent on	_
How big is the contribution relative to the proposed project budget?			Value of Proposal	
Significance of contribution to the recipient organization budget? Significance of contribution to the recipient project?				
Significance of contribution to the recipient organization?				
, <b>, , , , , , , , , , , , , , , , , , </b>			<b>.</b>	
		0		
What unique supports for community programming does the project propose?	None or Minimal	Scale of Development Multiplier		
What unique supports for community programming does the project propose?  Enter "1" in appropriate box	Medium	1.6		0
How many people are served by the receiving organization?	High	1.6		0
	, ,		Scoring Contingent on	
How big is the contribution relative to the proposed project budget?			Value of Proposal	
Significance of contribution to the recipient organization budget? Significance of contribution to the recipient project?				
Significance of contribution to the recipient project?  Significance of contribution to the recipient organization?				
Cigimoundo di donama no no notationi di gamzadoni				
		Scale of Development		
What level of support for special events does the project propose?  Enter "1" in appropriate box	None or Minimal  Medium	Multiplier 1.6		0
⊏inter i in appropriate box	IVIEUIUIII	1.0		U

Offset Checklist

How many people are served by the receiving organization?	F	ligh	1.6		0
How big is the contribution relative to the proposed project budget? Significance of contribution to the recipient special event budget? Significance of contribution to the recipient special event project? Significance of contribution to the recipient special event organization?				Scoring Contingent on Value of Proposal	
Does the project propose to include a public art component?  Enter "1" in appropriate box		No public art provided	Scale of Development Multiplier 1.6	0.25	0
Enter 1 in appropriate box		Public art exceeds 1% of the		0.25	
		roject budget	1.6	0.5	0
What civic engagement, community participation or leadership and innovation is demonstrated by the project?				1	
OBJECTIVE: Residents have options to receive effective information and provide input which is incorporated into decision making.	re		Scale of Development Multiplier		
Does the project's public consultation program exceed statutory requirements?	N	lotification	1.6	0.25	0
Enter "1" in appropriate box	c	Consultation with community/neighbours Collaboration	1.6 1.6	0.5 1	0
What additional social leadership or innovation is demonstrated by the project?					
OBJECTIVE: To lead through innovation.	_				
What other process or program innovations does this project propose?		Scoring Contingent on Value of nnovation	1.6		0
Describe and rate the other innovations:					
Total Offsets					67.582
Total Resulting Score					53.415

# Sustainability Screening Report Process Impact - Offset Matrix

## **Summary Page**

Overall Results	Impact	
		%
Economic Sustainability	-0.71	5.01
Environmental Stewardship	-3.55	25.08
Social Fabric	-9.90	69.91

Offset	
200	%
0.04	0.05
£6.	
11.20	16.57
56.35	83.38

Total Impact -14.17

Total Offset

Net Score 53.42

Economic Sustainability	
Income and Wages	0.00
Non-Residential Tax Assessment	-0.71

Environmental Stewardship	
Residential Water Consumption	-0.68
Commercial Water Consumption	0.00
Residential Solid Waste Generation	-0.49
Commercial Solid Waste Generation	0.00
All Building Energy use and GHG emissions	-1.83
Transportation	0.00
Infrastructure (sanitary-gravity)	0.00
Infrastructure (sanitary-pressure)	0.00
Environmentally Sensitive Lands	0.00
Land Consumption	0.00
Efficient Residential Land Use	0.00
Efficient Commercial Land Use	0.00
Efficient Industrial Land Use	0.00
Efficient Mixed Use Residential Land Use	0.00
Efficient Mixed Use Commercial Land Use	0.00
Metres of trails / capita	-0.55
Metres of new roads to service development	0.00

Social Fabric	8
Affordability of Market housing (in relation to median income)	-4.08
PAH Housing	-1.14
Seniors Housing	-0.92
Employee Housing	-0.69
Childcare spaces	-0.91
Library	-0.36
Food Bank Usage	-0.73
Social Assistance Payments	-0.72
Crimes Against Persons and Property	-0.36

Economic Sustainability				
0.00	InfraCycle Assessment			
0.00	Increasing commercial assessment			
0.00	New employment above median salary			
0.00	New employment outside of 4 significant sectors			
0.00	Floor space for Economic Development & Tourism			
0.04	Percentage of local construction labour value			
0.00	Economic leadership or innovation			

Environmental Stewardship				
0.00	Residential / commercial mix of uses			
2.00	Higher density than current levels			
0.00	Access to community services from residences			
0.00	Access to services from the commercial site			
0.40	Water saving measures			
0.00	Rain water harvesting system or infiltration			
0.40	Construction waste diversion rate			
0.80	Long-term, operating waste diversion			
0.00	Parking stalls are un-assigned			
0.40	Bike parking of adequate quality			
0.80	Average size of the dwellings			
0.00	LEED Certified			
2.40	Built Green Certified			
0.00	Other green building certification programs			
0.00	Commercial energy consumption reduction			
3.20	Residential energy consumption reduction			
0.80	Environmentally sensitive land protection			
0.00	Minimize density adjacent to sensitive lands			
0.00	Reuse an existing contaminated site			
0.00	Environmental leadership or innovation			

Social	Fabric
0.00	Units of perpetually affordable housing
0.00	Cash contribution towards PAH
53.15	Bedrooms of employee housing
0.00	Bedrooms for employees earning < median income
0.00	Cash contribution towards employee housing
0.00	Units of seniors housing
3.20	Percentage of the employees housed
0.00	Employees rental assistance 10% below market levels
0.00	Percentage of site ares for social interaction
0.00	Reuse an existing historic property or building
0.00	Exceed minimum municipal reserve requirements
0.00	Accessible recreation or cultural facilities or programs
0.00	Contribution to recreation facilities
0.00	Support school enrollment
0.00	Support for current childcare facilities
0.00	Support for cultural establishments
0.00	Support for other non-profit community organizations
0.00	Unique supports for community programming
0.00	Support for special events
0.00	Public art component
0.00	Public consultation program
0.00	Social leadership or innovation

Background Stats	Unit / Value
Total Commercial Floor Space (sq. m.)	353,926
,	
Total Number of Employees	4,267
Total Hamber of Employees	1,201
Total Employees in leasable space	2,806
Total Employees in leasable space	2,000
Total Project Employees	-
Scale of employment relative to total employees in	
town	-
Number of employees per m2 CEA	0.007020004
Number of employees per m2 GFA  Population	0.007929081
Population	12317
Number of Dwelling Units  Average number of occupants/unit	8303 2.36
Average number of occupants/anit	2.00
Mixed Use Residential Ratio	0.000
Mixed Use Commercial Ratio	0.000 0.000 Check
Assignment of MU Site to Residential	0.000
765 ignificant of two one to residential	0.000
Assignment of MU Site to Commercial	0
Equivalent residential population	44.84
Equivalent commercial population	
Equivalent commercial population	0.0
Equivalent mixed use residential population	0.0

Source	Data Comments
Commercial Space Inventory Spreadsheet	Information provided by assessor, Frank Watson from assessment roll.
2011 Census, Table 1.16 - Canmore employees	Includes those in the labour force working in Canmore.
Eligble emplyees from worksheet	
Calculated using the cells above.	Makes an assumption about a linear connection between commercial space and population. The way that the data is manipulated is a linear connection and assumes full employment and that new positions are filled with new labour to the community. The connection may not be linear especially if there is labour potential in the community to fill new positions.
2011 Census 2011 Census (page 4)(Table 1.1) 2011 Census (page 4)(Table 1.1)	Includes only the permanent population.  Dwellings for permanent residents only.  Ratio based only on permanent residents
Calculated from applicant information Calculated from applicant information	Ratio of project that is residential based on GFA Ratio of project that is commercial based on GFA
Assignment of site to MU residential in hectares  Actual area assigned to commercial (m2)	Assignment of site area for residential based on above ratio so that more realistic density calculations can be derived.  Assignment of site area for commercial based on above ratio so that more realistic density calculations can be derived.
Calculated using average per unit multiplied by numner of new units and adds in the mixed use residential equivalent  Calculated using new GFA multiplied by employees per GFA unit, and adds in the mixed use commercial equivalent	Assumes a straight line growth based on the average number of persons per dwelling mulitplied by the number of new dwelling units.  Assumes that if new commercial space is created then a certain number of new employees is also created based on a linear extrapolation of the existing employees per sq. metre ratio.  Simply uses the same rationale as above for mixed use projects

Equivalent mixed use commercial population  Total New Residents  Resid Scale of development multiplier Commercial Scale of development multiplier Industrial Scale of development multiplier Mixed Use Scale of Development Multiplier FINAL SCALE OF DEVELOPMENT MULTIPLIER  Mixed Use Residential GFA Mixed Use Commercial GFA Area used for scaling	0.0 44.8 1.6 0.0 0.0 0.0 1.6	Importance weighting (multiplier) based on size of project (square footage).	Simply uses the same rationale as above for mixed use projects  Sums the four above and subject to the same assumptions.  IF <1000, 1, IF <2000, 1.2, IF <4000, 2, IF <8000, 4, IF <12000, 6, IF <20000, 8, IF <30000, 10, IF >=30000, 12
Economic  Median Income  Assessment value: commercial Assessment value: residential	\$37,400.00 \$856,028,380 \$4,571,416,840	Stats Can (Community Monitoring Report 2010)  Bylaw 14-2011 Mill Rate Bylaw  Bylaw 14-2011 Mill Rate Bylaw	Individual Median Income  Gross value of assessment Gross value of assessment
Environmental  Water consumption-resid/person/day Total resid water consumption m3 Water consumption-commercial/account/day  Total commercial water consumption m3 ICI Water Consumption per sq. m	129 844,606 5,530 803,359 2.2699	Residential litres per person/day from 2010 (ESAP) ESAP Residential water consumption (2010) Commercial litres per account/day from 2010 ESAP Commercial water consumption annually (2010)	Assuming a straight up per capita impact based on average number of residents per dwelling unit, residents created per square m of commercial floor space or a combination of both.
Residential Solid Waste/capita  Total resid solid waste tonnes	0.17 (tonno 0.17 person	` ' ' ' '	Assuming a straight up per capita impact based on average number of residents per dwelling unit, residents created per square m of commercial floor space or a combination of both.
Non-Residential Solid Waste per sq. m. Total Solid Waste Production Total Residential Solid Waste Production  Total Non-Resid. Solid Waste Tonnes	0.0317 14,333 3,111 11,222	Calculated ESAP Total solid waste (2010) ESAP Residential solid waste (2010) Calculated	Calculates the amount of solid waste created per square metre of commercial space. Assumes a simple linear connection.  Resulting Non-Resid. Solid Waste - derived from total waste minus residential waste numbers

Energy Use and GHG Emissions/capita Total GHG Emissions (tonnes CO2e)	13.2 161,519	ESAP Per-capita GHG emissions (2010) – permanent population (tonnes CO2e/person) ESAP Total community GHG emissions (2010)	Assuming a straight up per capita impact based on average number of residents per dwelling unit, residents created per square m of commercial floor space or a combination of both.
Total area of residential parcels	3,207,996	From GIS maps prepared by Patricia and Alaric (see "LandUses_Working.mxd" shortcut saved in background info folder).	The data is based on pure net density, all roads and reserves are excluded and only the actual development site is included. This also only includes residential areas, not mixed use areas. Density
Developed Residential Density	units per 25.88 hectare	Calculated	calculations therefore are not exactly accurate. A more accurate number would back out the dwelling unit numbers in mixed use areas. Separating out the mixed use areas would be very difficult to do, if not impossible.
Total area of Commercial parcels	706,005	From GIS maps prepared by Patricia and Alaric (see "LandUses_Working.mxd" shortcut saved in background info folder).	Information provided by assessor, Frank Watson from
Developed Commercial Space  Developed Commercial Density	298,405 sq. metres Floor Area 0.423 Ratio	Commercial Space Inventory Spreadsheet  Calculated.	assessment roll.
Total area of Industrial parcels  Developed Industrial Space	168,857 sq. metres 55,521 sq. metres	From GIS not including Rock Quarry. See "LandUses_Working.mxd" shortcut saved in background info folder.  Commercial Space Inventory Spreadsheet	Information provided by assessor, Frank Watson from assessment roll.
Developed Industrial Density  Total Vacant Undeveloped Land	0.329 Floor Area Ratio		
Vacant Undeveloped Land w/i 200m of ESA	2,711,164	From GIS maps prepared by Patricia and Alaric. "EASs_For_Footprinting.mxd"	This only measures vacant undeveloped areas next to ESAs and does not included already developed areas next to ESAs. Developed areas adjacent to ESAs are therefore compared against the wrong data set; however, redevelopment in ESAs are anticipated to small and rare so this scenario is not substantive.

Average neighbourhood distance from WWTP - Gravity Sanitary  Average neighbourhood distance from WWTP - Pressure Sanitary	1364 2098	From GIS - see "Road and Sanitary lengths" Excel sheet for the summary  From GIS - see "Road and Sanitary lengths" Excel sheet for the summary	Considers the geographic centre of defined neighbourhoods and then averages the distances from those defined centres to theWaste Water Treatment Plant using the sanitary network Considers the geographic centre of defined neighbourhoods and then averages the distances from those defined centres to theWaste Water Treatment Plant using the sanitary network
Average neighbourhood distance from Downtown	2457	From GIS - see "Road and Sanitary lengths" Excel sheet for the summary	Considers the geographic centre of defined neighbourhoods and then averages the distances from those defined centres to the intersection of Main Street and 7th Avenue using the road network
Metres of maintained Trails	59200 metres	From GIS / TCA data.	
Per capita maintained trails	4.81	Calculated.	Simple arithmetic based on the current trail length divided by current population.
Metres of maintained Roads	87000	From GIS / TCA data.	
Per capita metres of maintained Roads Proposed new road per capita Required MR-low density Required MR-high density	7.06 0.00 10 15	Calculated.	Simple arithmetic based on the current trail length divided by current population.
Social	1		
Number of Childcare Spaces	139 (licensed)	2010 email from Brenda Caston, Community Enrichment Manager	
Childcare spaces per capita	0.01129	Calculated.	Simple arithmetic calculation based spaces divided by the current population.
Library materials per capita	4.9	2010 Community Monitoring Report	
Total library materials	60353.3	Calculated.	Simple arithmetic calculation based on materials per capita time the current population.
Food Bank (number of people served)	892	2010 Community Monitoring Report	
Food Bank (percent of population served)	7.242%	Calculated.	Simple arithmetic calculation based numbers served as a ratio of the current population.
Social Assistance Payments (people receiving)	310	2010 Community Monitoring (Stats Can 2010)	
Social Assistance Payments (percentage of tax filers)	3.30%	2010 Community Monitoring (Stats Can 2010)	
Crimes Against Persons Crimes Against Property	142 493	2010 Community Monitoring Report 2010 Community Monitoring Report	
Crimes against Prop and Pers	635	Calculated.	Simple addition of the two cells above to calculate all reported crimes.

Crime rate per person	0.052	Calculated.	Simple arithmetic calculation of the number of crimes in relation to the population in the year in which the statistics were reported.
Total number of all Affordable Housing units (PAH+EH+SH)	604	Calculation of PAH, EH and SH below	
Percentage of total dwelling units that are affordable	0.07274479	Calculated.	
Number of PAH units	148	CCHC inventory - current as off 2010	Simple arithmetic calculation of the number of PAH
% of PAH units Cash equivalent to PAH units	0.01782488 \$275,000	Calculated. From PAH Policy - PAH Build Guidelines	units in relation to the overall number of dwelling units in the community.
Number of Employee Housing (EH) bedrooms	370	Saved in Background "Employee housing stats 2011.xls"	Simple arithmetic calculation of the number of EH bedrooms in relation to the overall number of dwelling units in the community.
% of EH units  Cash equivalent to EH bedroom	0.04456221 \$115,000	Calculated. Based on Staff Res model (zero operating cost debenture is 4.1 Million/36 bedrooms)	
Number of Seniors Housing units	86	Data from Bow Valley Regional Housing (by phone 2011)	Simple arithmetic calculation of the number of seniors
% of Seniors Housing units	0.01035770	Calculated.	housing units in relation to the overall number of dwelling units in the community.
Average Sales Price Resid Unit	\$599,736	Remax Annual Sales Statistics 2010	Simple arithmetic calculation of the average residential
Ratio of Price to Median Income	16.04	Calculated.	sales price to the community individual median income.

2010 Assessment (from Bylaw 14-2011	I)			Upo	lated 8 Sept. 2011
Residential	\$	4,319,939,320			·
Tourist Home	\$	152,868,730			
Land – Vacant, Serviced	\$	96,730,860			
Non-residential			\$ 846,278,730		
Machinery & Equipment			\$ 356,850		
Seniors' Apartments	\$	1,877,930			
Linear-Electrical Generation			\$ 9,392,800		
	\$	4,571,416,840	\$ 856,028,380		
				\$	5,427,445,220
Percent of each type		0.8423	0.1577	_,	
			0.187256689		
New residential assessed total		\$4,587,699,840			
New non-residential assessed total			\$856,028,380		
		0.8427	 0.1573		
Project Assessment Ratios Calculated			0.1866		
Change in commercial assessment					
resulting from Project			-0.3549		
Assumption about sq. ft. of commercial					
assessment value		2418.6649			

### **ELIGIBLE EMPLOYEES**

Canmore Total employees from Census Updated Sept. 16, 2011 Used 2011 Census

	Eligible'	? Eligibility Rate	Rationale
Nature of Employment	% of Total		
Agriculture & Forestry	0.42		Excluded, no leasable space related to employees
Mining & Oil	3.34		Excluded, no leasable space related to employees
Manufacturing	1.55 E	1	1.55 Included
Construction	10.16	0.33	3.35 Excluded, no leasable space related to employees
			Ratio of 0.5 selected as many employees work in the field - no leasable space
Transportation, Comm., Utilities	4.63 E	0.5	2.32 related
Retail-Wholesale Trade	8.39 E	1	8.39 Included
Financial, Insurance, Real Estate	4.56 E	1	4.56 Included
Professional Services	4.97 E	1	4.97 Included
Government	5.22		Excluded, no leasable space related to employees
Education	5.6		Excluded, no leasable space related to employees
Accommodation & Food	17.14 E	1	17.14 Included
Personal Services	11.77 E	1	11.77 Included
			Ratio of 0.33 selected as many employees work in government / institutional
Health and Wellness	9.14 E	0.66	6.03 facilities that are not included in the leasable space areas
Professional Athlete	0.83		Excluded.
Other	1.81	0.25	0.45 Portion included.
Unknown	10.47	0.5	5.24 Portion included.

Eligible Employees	
	2,806

65.768 Total Eligible Percentage

2292

2. New informaiton of Non-Support for the Appeal - Chase Mullen

April 18, 2022

Subdivision and Development Appeal Board Canmore Civic Center 902 7 Avenue Canmore, Alberta T1W 3K1

Attn.: SDAB Clerk <u>sdab@canmore.ca</u>

RE: Subdivision & Development Appeal Board Hearing 1330, 1338, 1342 1st Avenue Plan 1095f, Block 94 that Portion of Lot 15 which lies to the SE of the NW 25 feet thereof and all of Lot 16 Plan 1095f, Block 94 Lot 14 and the NW 25 feet throughout of Lot 15 Plan 1095f, Block 94, Lot 13 13 Townhouse Units and 6 Common Amenity Housing Units Development Maximum Density, Maximum Eave Line Height, Maximum Canopy Projection in Rear Yard, and Building Stepback Variance Appeal against an approval by the Canmore Planning Commission.

My name is Chase Mullen and I own 1405/1407 1<sup>st</sup> Ave, 1414 2<sup>nd</sup> ave, 1402 2<sup>nd</sup> Ave and 1318 1<sup>st</sup> Ave. I am a born and raised local real estate developer who will be directly impacted by this development.

I am writing this letter to show my support for this development because I see the desired need for amenity housing within our community. By doing so, the developer has also shown that their proposed market units will be much smaller and will be some of the lowest cost new housing stock in Canmore.

Now I am just a developer in Teepee Town and being a resident may bring up the fact that the town of Canmore is creating a nightmare for residents due to parking requirements. My only objection would be to somehow implement rules for the amenity housing that only certain rooms would be granted a parking spot. At this point I am not sure how the SDAB could implement this but something to work with in the future.

Sincerely
-----------

Chase Mullen KOVA Homes Inc.

3.New information - Revised Letter of Support for the Appeal - Julia Schumacher

### **Katy Bravo-Stewart**

From: Julia Schumacher FOIP

Sent: April 20, 2022 1:51 PM
To: Katy Bravo-Stewart

**Subject:** Revised Appeal Statement for tomorrow.

**Follow Up Flag:** Follow up Flag Status: Flagged

Categories: UPCOMING SDAB

CAUTION: This email originated from outside of the organization. Do not click links or open attachments unless you recognize the sender and know the content is safe.

RE: Subdivision & Development Appeal Board Hearing 1330, 1338, 1342 1st Avenue Plan 1095f, Block 94 that Portion of Lot 15 which lies to the SE of the NW 25 feet thereof and all of Lot 16 Plan 1095f, Block 94 Lot 14 and the NW 25 feet throughout of Lot 15

Plan 1095f, Block 94, Lot 13

13 Townhouse Units and 6 Common Amenity Housing Units Development

Maximum Density, Maximum Eave Line Height, Maximum Canopy Projection in Rear Yard, and Building Stepback Variance

Appeal against an approval by the Canmore Planning Commission.

#### (Appeal on April 21st at 2:00 pm)

Hello, my name is Julia.

I own a home where I have lived with my family of 3, on the street & block of the proposed development, for the past 7.5 years.

I am not in agreement with the current proposal.

I'd like to see the existing regulations remain to set a neighbourhood standard and to properly manage the number of cars we have on our streets, which is already an issue. Increasing the maximum density in the neighbourhood will inevitably increase the number of cars on our street, Car street-parking is currently an eyesore in Tipi Town. We need to be making efforts to reduce on-street parking for all our developments moving forward. Especially when we consider the future development of our roads and sidewalks.

I'd like the set-back variance to allow for a permanent private parking driveway, per unit. And I'd like to see the property parking stall requirements increase, to include a legitimate and permanent private parking driveway per unit, regardless of the possibility of a garage. Not on Town property. Street parking is not a solution. Also, garages tend to be storage for gear, rather than parking. So garages are not a parking solution either.

At minimum; 1 single-car driveway, fully on private property, per ADU, per townhouse/4plex unit. Regardless of a garage.

Personally, we experience a high need for more parking spaces, within this particular block, as it is. Getting the cars off our street allows for a spaciousness that this neighbourhood needs, in order to see cyclists, kids, pedestrians. At a glance, we have a messy street. Allowing for cars to be tucked away on each private property will greatly increase the quality of our neighbourhood.

--

Julia Rayne Schumacher

4. New information of Neutral for the Appeal - Joey and Joanne Young

### **Katy Bravo-Stewart**

From: Joey Young FOIP

**Sent:** April 20, 2022 10:57 AM

**To:** Shared.Planning

**Subject:** SDAB Hearing PL20210423

**Follow Up Flag:** Follow up Flag Status: Flagged

Categories: UPCOMING SDAB

CAUTION: This email originated from outside of the organization. Do not click links or open attachments unless you recognize the sender and know the content is safe.

Hello SDAB Board Members, thank you for the opportunity to comment on the proposed development on 1st Ave.

Apologies for the late submission on this project but as there have been late correspondence and negotiations between the developer, town and some local affected community owners we wanted to see what transpired from those discussions first before submitting our objections. We have been a bit perplexed that such discussions are happening outside of what should be transparent planning discussions with the Town and the larger community, which is what an ASP process is intended to do?

There are open questions as to whether this and other developments happening in the TeePee town area are within the spirit and intent of the area and whether such developments, as being approved, meet the current and future needs of the local and broader community. Everyone understands and accepts that there will be some increased densificiation but it seems that the end goal is to cram as many units as possible into a small confined area and develop every square foot of space, which will lead to and already has impacted:

- Parking- between AirBnBs and new developments with only one outdoor space per unit (or none for some as approved under this proposal) and limited communal parking there is already illegal blocking of alleyways and other impacts on our roadways and travel ways. Will there be parking quotas established for the area or restrictions on rentals that don't have an assigned parking spot, i.e.can't own a vehicle? How would that be enforced?
- Water run-off- noticeable in many parts of the neighborhood during periods of heavy rain or during spring melt that there isn't adequate or functional drainage in some locations. I suspect this is being remediated?
- Servicing- servicing hasn't been able to keep up with use and numbers of permanent and temporary people. In
  fact, there was a previous attempt by the town to castigate local residents for not taking care of keeping the
  garbage area on 13th St clean and tidy when it was abundantly clear excess garbage and recycling was the
  product of temporary visitors staying at an adjacent airbnb. Increasing the number of temporary visitors or
  residents (i.e. the dormitory style staff accommodation, aka common amenity housing) mixed in with
  permanent residents and owners will only exacerbate this issue without dedicated resources toward service
  provision and bylaw enforcement
- Community family living- with avg prices going for near or over 1 million dollars and limited amenities available
  in proximity, the loss of community character for families is unmistakable. These developments won't help with
  affordability or desired lifestyle conditions for families or professional workers. There is also little to no green
  space or amenities in the immediate area that are under the provision or control of the town.
- Changes to the AS Plan- there are several variances being applied to this development that aren't simple, they are substantial both individually and collectively. Is it about more or better? At what point will a renewed ASP for the area be triggered and will there be a new vision and objectives be laid out for existing and new residents, owners and prospective buyers be able to weigh in?

Should the board approve the plan as is (or with amendments) and continue to increase densities in the neighbourhood, we offer the following suggestions to potentially accommodate, to some extent, existing and future residents and users of the TeePee town area:

- Ensure that there is a least one parking spot for each unit being created and adequate on-street or communal parking to accommodate visitors, etc.
- Consider a curbed dedicated pedestrian and biking lane instead of a sidewalk (which people tend not use in
  other similar residential areas) to improve community travel and safety which will be impacted by significantly
  increased traffic. Increased numbers requires increased formalization
- Upgrade and put utility and service lines below ground to increase usable space, enhance sight lines and reduce impacts to servicing
- Ensure that new build designs and positioning takes into consideration adjacent units and tries to minimize impacts on their use, enjoyment wherever possible.
- Consider placing the staff accomodation along 17th Street (old hotel) in the commercial zone where it belongs as that is its function and style of accomodation. A further benefit of this approach is that it is right along potential future busing and transportation routes direct to downtown and the highway, which can reduce need for vehicles for some residents.
- Initiate a discussion with the provincial government (AHS/Infrastructure) to improve amenities in the hospital area, which is the last and only green or recreational space in this area of town. The addition of a modern playground and off-leash dog park etc. would go a long way to enhance community well-being and mental health.

We will attempt to sit-in on the virtual meeting on the 21st however the timing may conflict with other work commitments. We appreciate the opportunity to provide our input to this process and your consideration of our concerns and suggestions to make the community both desirable and livable into the future.

Sincerely, Joey and Joanne Young

Unit 2- 1411 1st Avenue,



**End of Agenda Package**